7123871

NOTARY REGISTRATION NUMBER:

GENERAL NOTES

1. PROPERTY AS SHOWN IS A PORTION OF:

TAX MAP NO.: 4810100013 = #1326 JAMESTOWN ROAD TAX MAP NO.: 4810100014 = #1322 JAMESTOWN ROAD TAX MAP NO.: 4810100015 = #1324 JAMESTOWN ROAD

- 2. PROPERTY AS SHOWN IS CURRENTLY ZONED "B-1" GENERAL BUSINESS.
- 3. THIS PLAT IS BASED UPON RECORD INFORMATION AND FIELD SURVEYS PREVIOUSLY PERFORMED BY AES CONSULTING ENGINEERS AND DOES NOT REPRESENT A CURRENT FIELD SURVEY. EASEMENTS OF RECORD MAY EXIST BUT ARE NOT SHOWN ON THIS PLAT. THIS PLAT WAS PREPARED WITHOUT THE BENEFIT OF A CURRENT TITLE REPORT.
- UNLESS OTHERWISE NOTED, ALL DRAINAGE EASEMENTS DESIGNATED ON THIS PLAT SHALL BE PRIVATE.
- ALL UTILITIES SHALL BE PLACED UNDERGROUND IN ACCORDANCE WITH SECTION 19-33 OF THE JAMES CITY COUNTY SUBDIVISION ORDINANCE.
- 6. ANY EXISTING, UNUSED WELLS SHALL BE ABANDONED IN ACCORDANCE WITH STATE PRIVATE WELL REGULATIONS AND JAMES CITY
- 7. ALL PARCELS SHALL BE SERVED BY PUBLIC SEWER AND PUBLIC WATER.
- NEW MONUMENTS SHALL BE SET IN ACCORDANCE WITH SECTIONS 19-34 THRU 19-36 OF THE JAMES CITY COUNTY SUBDIVISION
- 9. THIS PROPERTY IS IN FIRM ZONE "X" AS SHOWN ON COMMUNITY PANEL 51199C0040D, DATED 1/16/2015 OF THE FLOOD INSURANCE RATE MAPS FOR JAMES CITY COUNTY, VIRGINIA. ALL AREAS ON THIS SITE ARE ZONE "X", DEFINED AS AREAS DETERMINED TO BE OUTSIDE THE 500 YEAR FLOOD ELEVATION.
- 10. EASEMENTS DENOTED AS "JCSA UTILITY EASEMENTS" ARE FOR THE EXCLUSIVE USE OF THE JAMES CITY SERVICE AUTHORITY AND THE PROPERTY OWNER. OTHER UTILITY SERVICE PROVIDERS DESIRING TO USE THESE EASEMENTS WITH THE EXCEPTION OF PERPENDICULAR UTILITY CROSSINGS MUST OBTAIN AUTHORIZATION FOR ACCESS AND USE FROM JCSA AND THE PROPERTY OWNER. ADDITIONALLY, JCSA SHALL NOT BE HELD RESPONSIBLE FOR ANY DAMAGE TO IMPROVEMENTS WITHIN THIS EASEMENT FROM ANY
- 11. VDOT SHALL HAVE NO RESPONSIBILITY FOR THE MAINTENANCE OF ANY STORMWATER MANAGEMENT FACILITY OR OUTFALL STRUCTURE LOCATED OUTSIDE OF VDOT MAINTAINED RIGHT OF WAY LIMITS. VDOT SHALL HAVE THE RIGHT TO ENTER ANY STORMWATER MANAGEMENT FACILITY OR OUTFALL STRUCTURE WITHIN THE PROPERTY SHOWN ON THIS PLAT IN ORDER TO UNDERTAKE ANY CORRECTIVE MEASURES TO ALLEVIATE PROBLEMS THAT MAY ADVERSELY AFFECT THE SAFE OPERATION OR INTEGRITY OF ANY VDOT MAINTAINED RIGHT OF WAY. VDOT MAY ALSO ENTER OTHER PROPERTY SHOWN ON THIS PLAT AS COMMON AREA IN ORDER TO OBTAIN ACCESS TO, OR TO UNDERTAKE SUCH CORRECTIVE MEASURED TO, SUCH STORMWATER MANAGEMENT FACILITY OR OUTFALL STRUCTURE. THE OWNER AGREES TO INDEMNIFY AND HOLD VDOT HARMLESS FROM AND AGAINST ANY AND ALL CLAIMS, DEMANDS, LAWSUITS, LIABILITIES, LOSSES, DAMAGES AND PAYMENTS, INCLUDING ATTORNEY'S FEES, CLAIMED BY THE OWNER OR ANY THIRD PARTY AS A RESULT OF VDOT'S ACCESS TO FACILITIES OR STRUCTURES, OR CORRECTIVE MEASURES DESCRIBED ABOVE.
- 12. ALONG ALL PLANTING STRIPS AND WITHIN ALL SIGHT DISTANCE TRIANGLES, THE AREA BETWEEN 2 AND 7 FEET ABOVE GROUND SHALL BE MAINTAINED AS A CLEAR ZONE TO PRESERVE SIGHT LINES AND ACCOMMODATE PEDESTRIANS.

CERTIFICATION OF SOURCE OF TITLE - TAX MAP NO.: 4810100013

THE PROPERTY SHOWN AS PARCEL 4810100013 WAS CONVEYED FROM THOMAS M. SMITH TO JCP1 LP BY DEED DATED MAY 13, 2005, AND RECORDED MAY 13, 2005 AS INSTRUMENT #050010459 IN THE OFFICE OF THE CLERK OF THE CIRCUIT COURT OF THE CITY OF WILLIAMSBURG AND COUNTY OF JAMES CITY, VIRGINIA

CERTIFICATION OF SOURCE OF TITLE - TAX MAP NO.: 4810100014

THE PROPERTY SHOWN AS PARCEL 4810100014 WAS CONVEYED FROM WILLIAMSBURG HOLDINGS, L.L.C., A VIRGINIA LIMITED LIABILITY COMPANY TO JCP1 LP BY DEED DATED DECEMBER 1, 2006, AND RECORDED DECEMBER 1, 2006 AS INSTRUMENT #060028689 IN THE OFFICE OF THE CLERK OF THE CIRCUIT COURT OF THE CITY OF WILLIAMSBURG AND COUNTY OF JAMES CITY, VIRGINIA

<u>CERTIFICATION OF SOURCE OF TITLE</u> - TAX MAP NO.: 4810100015

THE PROPERTY SHOWN AS PARCEL 4810100015 WAS CONVEYED FROM WILLIAMSBURG HOLDINGS, L.L.C., A VIRGINIA LIMITED LIABILITY COMPANY TO JCP1 LP BY DEED DATED DECEMBER 1, 2006, AND RECORDED DECEMBER 1, 2006 AS INSTRUMENT #060028689 IN THE OFFICE OF THE CLERK OF THE CIRCUIT COURT OF THE CITY OF WILLIAMSBURG AND COUNTY OF JAMES CITY.

SURVEYOR'S CERTIFICATE

I HEREBY CERTIFY THAT TO THE BEST OF MY KNOWLEDGE AND BELIEF, THIS PLAT COMPLIES WITH ALL OF THE REQUIREMENTS OF THE BOARD OF SUPERVISORS AND ORDINANCES OF THE COUNTY OF JAMES CITY, VIRGINIA, REGARDING THE PLATTING OF SUBDIVISIONS WITHIN THE COUNTY.

STEPHEN C. LETCHFORD L.S. #2772 DATE

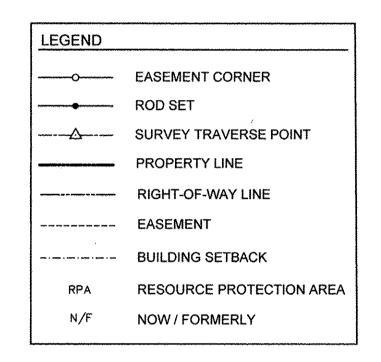
CERTIFICATE OF APPROVAL

THIS SUBDIVISION IS APPROVED BY THE UNDERSIGNED IN ACCORDANCE WITH EXISTING SUBDIVISION REGULATIONS AND MAY BE ADMITTED TO RECORD.

Ellen Cook 6/6/17 SUBDIVISION AGENT OF JAMES CITY COUNTY

COUNTY/CITY LINE "JAMES CITY COUNTY" KATHRYM **WILLIAMSBURG**" WINSTON TERRACE COURT COLONS COLONY SQUARE COLONY SQUARE
SHOPPING CTR SIT **KI**NGSWOOD /Subdivis**ky** JAMES SQUARE GARDENS **W**BDIVISION **VICINITY MAP**

SCALE 1"=1000"



AREA TABULATION			
PARCEL 4810100013		83,110 S.F.	1.908 AC.±
PARCEL 4810100014		38,730 S.F.	0.889 AC.±
PARCEL 4810100015		8.414 S.F.	0.193 AC.±
	TOTAL	130,254 S.F.	2.990 AC.±
PARCEL 1		50,934 S.F.	1.169 AC.±
PARCEL 2		39,952 S.F.	0.917 AC.±
PARCEL 3		39.368 S.F.	0.904 AC.±
	TOTAL	130,254 S.F.	2.990 AC.±


∠ Large/Small Plat(s) Recorded herewith as #_1700 [1832

STATE OF VIRGINIA CITY OF WILLIAMSBURG & COUNTY OF JAMES CITY CIRCUIT COURT. THIS 8th DAY OF JUNE, 2017. THE PLAT SHOWN HEREON WAS PRESENTED AND ADMITTED TO THE RECORD AS THE LAW DIRECTS. @ 8:53 AM/PHH INSTRUMENT # 1700 11832

Arry storey DC MONA A. FOLEY, CLERK

REF: JCC # S-0038-2016

1 2/14/17 REVISED PER COMMENTS DATED 12/7/16 LBA Revised Date Description Ву





Hampton Roads |

BOUNDARY LINE ADJUSTMENT AND PROPERTY LINE EXTINGUISHMENT PLAT OF THE PROPERTIES OWNED BY

JCP1 LP

PARCELS 4810100013, 4810100014 & 4810100015

Project Contacts: SCL/JAG

Sheet Number

9572-04

11/10/16

Date:

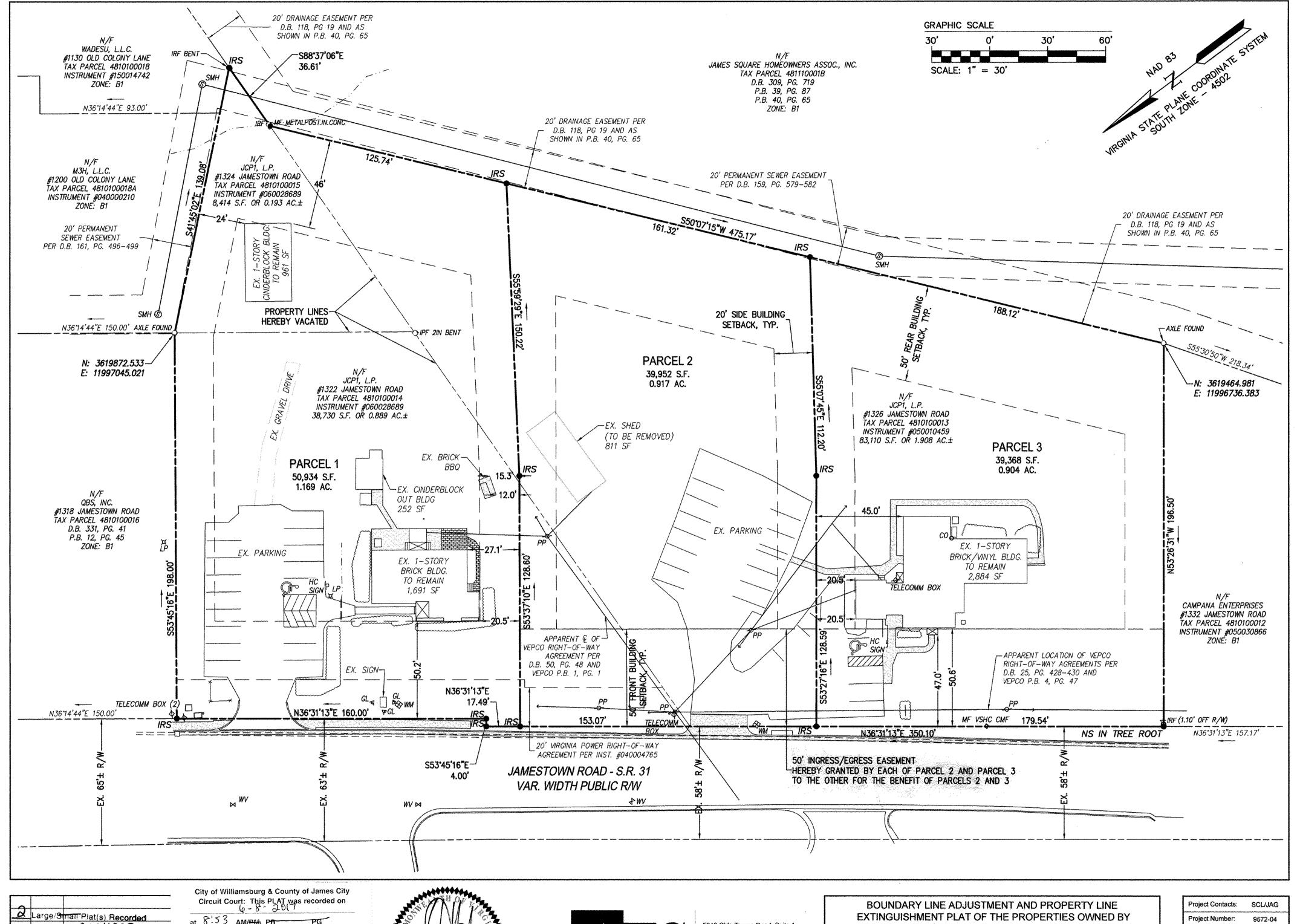
Project Number:

AS NOTED


Middle Peninsula

Central Virginia

JAMESTOWN DISTRICT JAMES CITY COUNTY VIRGINIA



2 Large/Small Plat(s) Recorded at 8:53 AM/PM, PB herewith as # 170011832 Document # 170011830 MONA A. FOLEY, CLERK 2/14/17 REVISED PER COMMENTS DATED 12/7/16 LBA Revised By Date Description



CONSULTING ENGINEERS

Hampton Roads | Central Virginia

5248 Olde Towne Road, Suite 1 Williamsburg, Virginia 23188 Phone: (757) 253-0040 Fax: (757) 220-8994 www.aesva.com

Middle Peninsula

JCP1 LP

2-04
0/16
0

JAMESTOWN DISTRICT

JAMES CITY COUNTY

PARCELS 4810100013, 4810100014 & 4810100015

2 OF 2

VIRGINIA