


I HEREBY CERTIFY THAT THE PLAN PREVIOUSLY RECORDED FOR GOVERNOR'S GROVE AT FIVE FORKS, A CONDOMINIUM AT INSTRUMENT NO. 160009184 ACCURATELY DEPICT THE UNITS AND RELATED IMPROVEMENTS SHOWN AND THAT THEY COMPLY WITH THE CODE OF VIRGINIA OF 1950, AS AMENDED 55-79.58(B) AND ARE SUBSTANTIALLY COMPLETE.

I HEREBY CERTIFY THAT THIS PLAT IS ACCURATE AND COMPLIES WITH THE PROVISIONS OF SECTION 55-79.58 (A) OF THE CODE OF VIRGINIA 1950 AS AMENDED.

William S. FELTS LIC. #3149

03/23/2017 DATE



AREA TABLE

PARCEL	SQ. FT.	ACRES
PHASE 7 SUBMITTED LAND	38,385	0.881
PREVIOUSLY SUBMITTED LAND	180,210	4.137
ADDITIONAL LAND	434,641	9.978
TOTAL	653,236	14.996

PLAT OF PHASE 7

GOVERNOR'S GROVE AT FIVE FORKS A CONDOMINIUM

LOCATED IN THE BERKELEY DISTRICT JAMES CITY COUNTY, VIRGINIA

DATE: 03/23/2017 SCALE: 1" = 100' JOB# 06-460 SHEET: 1 OF 3



Engineering & Surveying Consultants

3925 Midlands Road, Williamsburg, VA 23188
Phone: (757) 565-1677 Fax: (757) 565-0782
web: landtechresources.com

JCC Subdivision Agent &C Approval Not Required



SUBMITTED LAND



PREVIOUSLY SUBMITTED LAND

3 (Large/Small Plat(s) Recorded herewith as # 17006746

City of Williamsburg & County of James City Circuit Court: This PLAT was recorded on 3-30-2011 at 9:24 (AMPM, PB ______ PG ____

Document # 170006746 MONA A. FOLEY, CLERK

Mona A. Adery

LINE TABLE								
NO.	DIRECTION	DISTANCE						
L1	N 10°44'30" W	57.40'						
L2	S 27'48'08" E	15.00'						
L3	N 62'11'52" E	52.25'						
L4	N 73°15'18" E	18.75'						
L5	S 53'20'30" W	17.63						
L6	S 58'14'37" W	37.63'						
L7	S 60'24'36" W	11.43'						
L8	S 70'12'23" W	12.96'						

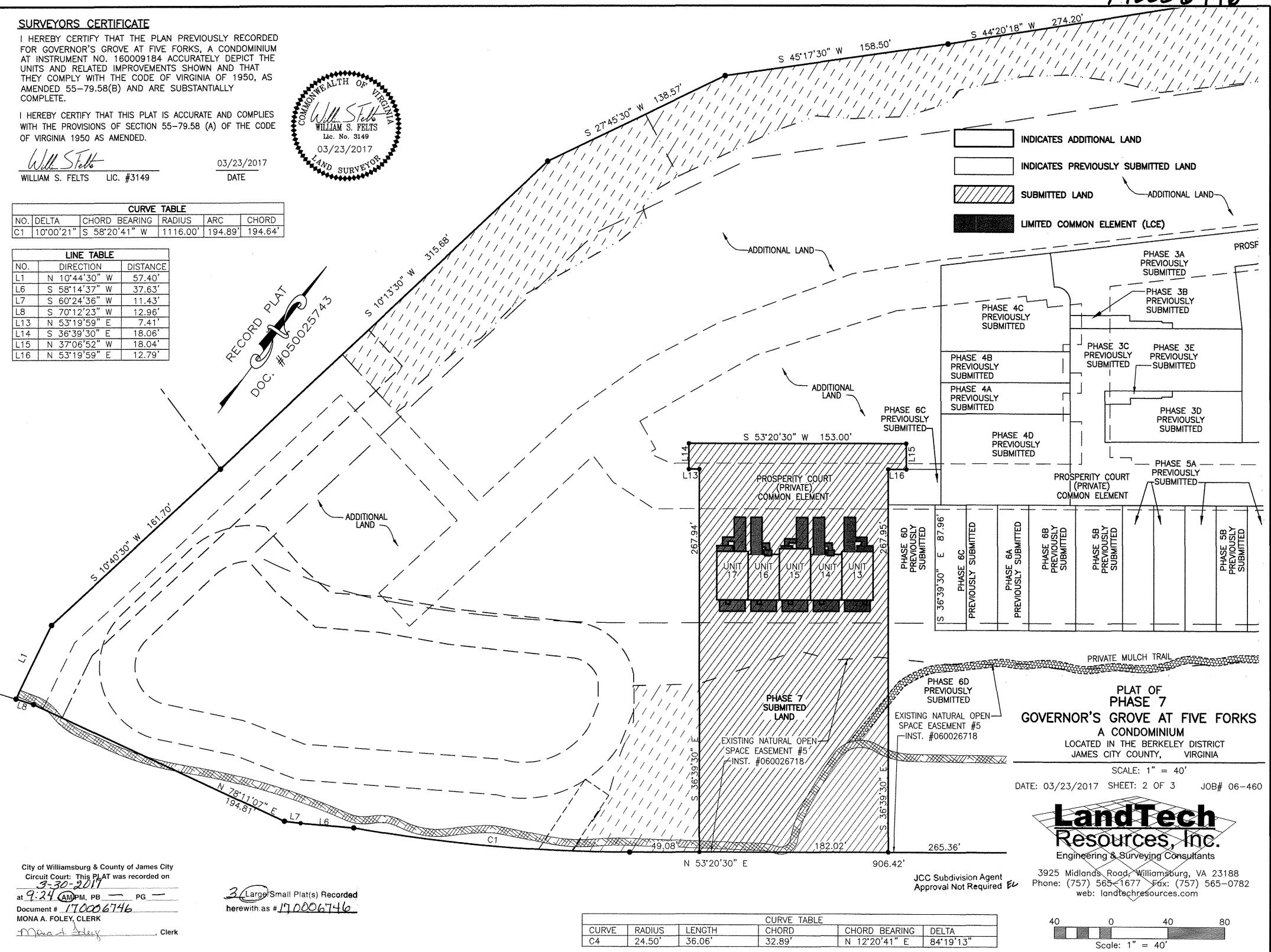
M 553733' E 63 60' A 5 20 10' A 5 20 10' A 5 20 10' A 6 20 10' A 6 20 10' A 7 20 10

GENERAL NOTES

- 1. THIS PLAT WAS PRODUCED WITHOUT A TITLE REPORT AND MAY NOT REFLECT ALL MATTERS AFFECTING PROPERTY.
- 2. THIS PROPERTY APPEARS TO FALL IN ZONE "X" AS SHOWN ON FLOOD INSURANCE RATE MAP 51095C0119D, DATED DECEMBER 16, 2015.
- 3. ALL UNITS TO BE SERVED BY PUBLIC WATER AND SEWER.
- 4. ALL LAND AND IMPROVEMENTS OUTSIDE OF BUILDINGS AND WITHIN PHASE LIMITS SHALL BE KNOWN AS COMMON ELEMENT EXCEPT FOR LIMITED COMMON ELEMENTS DESIGNATED ON PLAT AND BUILDING PLANS.
- 5. THIS PARCEL OF LAND WAS CONVEYED TO GOVERNOR'S GROVE AT FIVE FORKS, L.L.C. BY DEED RECORDED IN INSTRUMENT #070006512.
- 6. THE STREETS WITHIN THIS CONDOMINIUM SHALL BE KNOWN AS COMMON ELEMENT AND NOT A PUBLIC DEDICATED RIGHT-OF-WAY.
- 7. PHASE 7 IS SUBMITTED LAND. THE REMAINING PROPERTY HAS BEEN PREVIOUSLY SUBMITTED OR IS ADDITIONAL LAND. ALL ADDITIONAL LAND AND ALL COMMON ELEMENTS ARE WITHDRAWABLE LAND.
- 8. PROFFERED COVENANTS, RESTRICTIONS, AND CONDITIONS AFFECTING THIS PROPERTY HAVE BEEN RECORDED AS INST. #050019045.
- 9. THE LOCATION OF THE PRIVATE MULCH TRAIL AND THE ASPHALT MULTI-PURPOSE TRAIL ARE APPROXIMATE ONLY AND SUBJECT TO CHANGE.

00	0_	100	·	00 300
		Scale: 1"	= 100'	

CURVE TABLE									
NO.	DELTA	CHORD BEARING	RADIUS	ARC	CHORD				
C1	10'00'21"	S 58'20'41" W	1116.00'	194.89	194.64				




I HEREBY CERTIFY THAT THE PLAN PREVIOUSLY RECORDED FOR GOVERNOR'S GROVE AT FIVE FORKS, A CONDOMINIUM AT INSTRUMENT NO. 160009184 ACCURATELY DEPICT THE UNITS AND RELATED IMPROVEMENTS SHOWN AND THAT THEY COMPLY WITH THE CODE OF VIRGINIA OF 1950, AS AMENDED 55-79.58(B) AND ARE SUBSTANTIALLY COMPLETE.

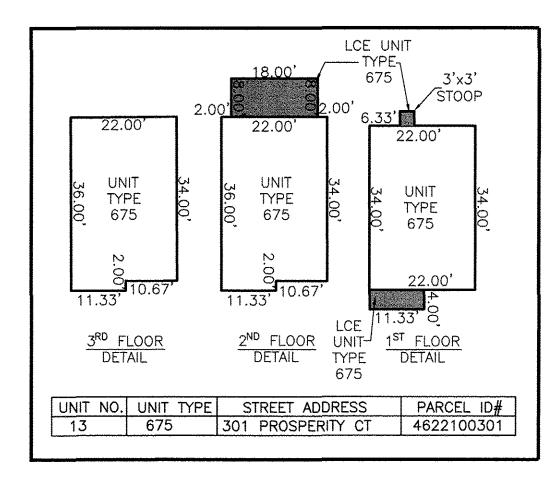
I HEREBY CERTIFY THAT THIS PLAT IS ACCURATE AND COMPLIES WITH THE PROVISIONS OF SECTION 55-79.58 (A) OF THE CODE OF VIRGINIA 1950 AS AMENDED.

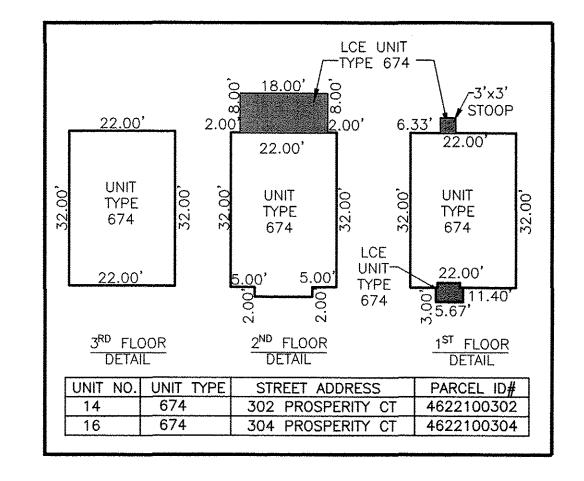
03/23/2017 DATE

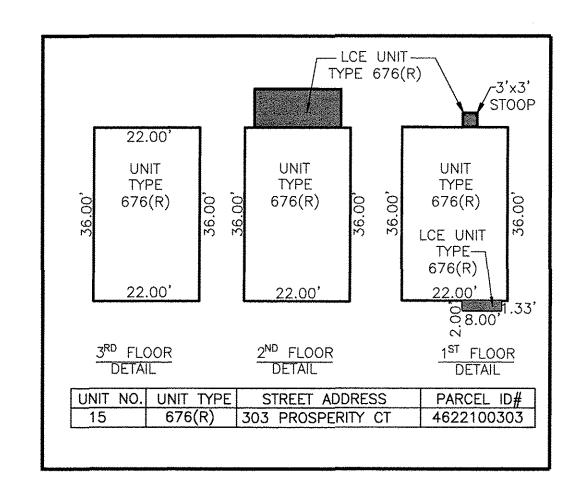
Willi Stelle

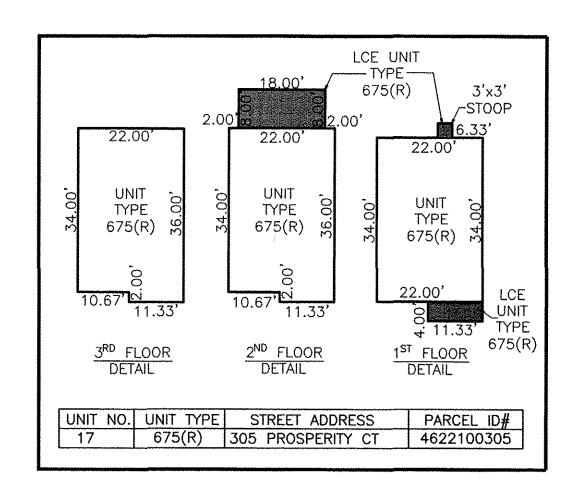
WILLIAM S. FELTS LIC. #3149

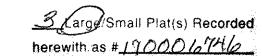












City of Williamsburg & County of James City
Circuit Court: This PLAT was recorded on
3-30-2017
at 9:24 AMPM, PB PG
Document # 170006746
MONA A. FOLEY, CLERK

Clerk

PLAT OF PHASE 7 GOVERNOR'S GROVE AT FIVE FORKS A CONDOMINIUM

LOCATED IN THE BERKELEY DISTRICT JAMES CITY COUNTY, VIRGINIA

SCALE: 1" = 40'

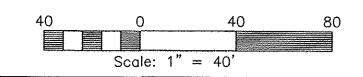
JOB# 06-460

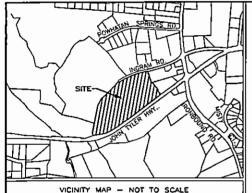
DATE: 03/23/2017 SHEET: 3 OF 3



3925 Midlands Road, Williamsburg, VA 23188
Phone: (757) 565-1677 Fax: (757) 565-0782
web: landtechresources.com

JCC Subdivision Agent Approval Not Required





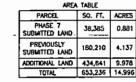
I HEREBY CERTIFY THAT THE PLAN PREMOUSLY RECORDED FOR COVERNOR'S GROVE AT FIVE FORKS, A CONDOMINIUM AT INSTRUMENT NO. 160009184 ACCURATELY DEPICT THE UNITS AND RELATED IMPROVEMENTS SHOWN AND THAT THEY COMPLY WITH THE CODE OF VIRGINIA OF 1950, AS AMENDED 55-79,58(B) AND ARE SUBSTANTIALLY

I HEREBY CERTIFY THAT THIS PLAT IS ACCURATE AND COMPLIES WITH THE PROVISIONS OF SECTION 55-79.58 (A) OF THE CODE OF VERGENIA 1950 AS AMENDED.

WILLIAM S. FELTS UC. \$3149

03/23/2017 DATE

03/23/2017



PLAT OF PHASE 7

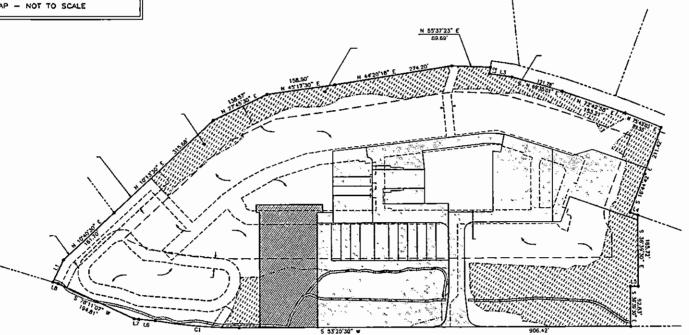
GOVERNOR'S GROVE AT FIVE FORKS A CONDOMINIUM

LOCATED IN THE BERKELEY DISTRICT JAMES CITY COUNTY, VIRGINIA

DATE: 03/23/2017 SCALE: 1" = 100" JOB# 06-460 SHEET: 1 OF 3



3925 Midlands Road Williamsburg, VA 23188 Phone: (757) 563 1677 Fox: (757) 565-9782 web: londbachresources.com





SUBMITTED LAND



PREMOUSLY SUBMITTED LAND

GENERAL NOTES

 ∞ ÷ -0

- THIS PLAT WAS PRODUCED WITHOUT A TITLE REPORT AND WAY NOT REFLECT ALL MATTERS AFFECTING PROPERTY.
- 2. THIS PROPERTY APPEARS TO FALL IN ZONE "X" AS SHOWN ON FLOOD INSURANCE RATE MAP 51095001190, DATED DECEMBER 16, 2015.
- 3. ALL UNITS TO BE SERVED BY PUBLIC WATER AND SEWER
- 4. ALL LAND AND IMPROVEMENTS OUTSIDE OF BUILDINGS AND WITHIN PHASE LIMITS SHALL BE KNOWN AS COMMON ELEMENT EXCEPT FOR LIMITED COMMON ELEMENTS DESIGNATED ON PLAT AND BUILDING PLANS.

- STATES OF THE PROPERTY OF THE STATES WITHIN THIS CONDOMINIM SHALL BE KNOWN AS COMMON ELEMENT AND NOT A PUBLIC DEDICATED RICHT-OF-WAY.

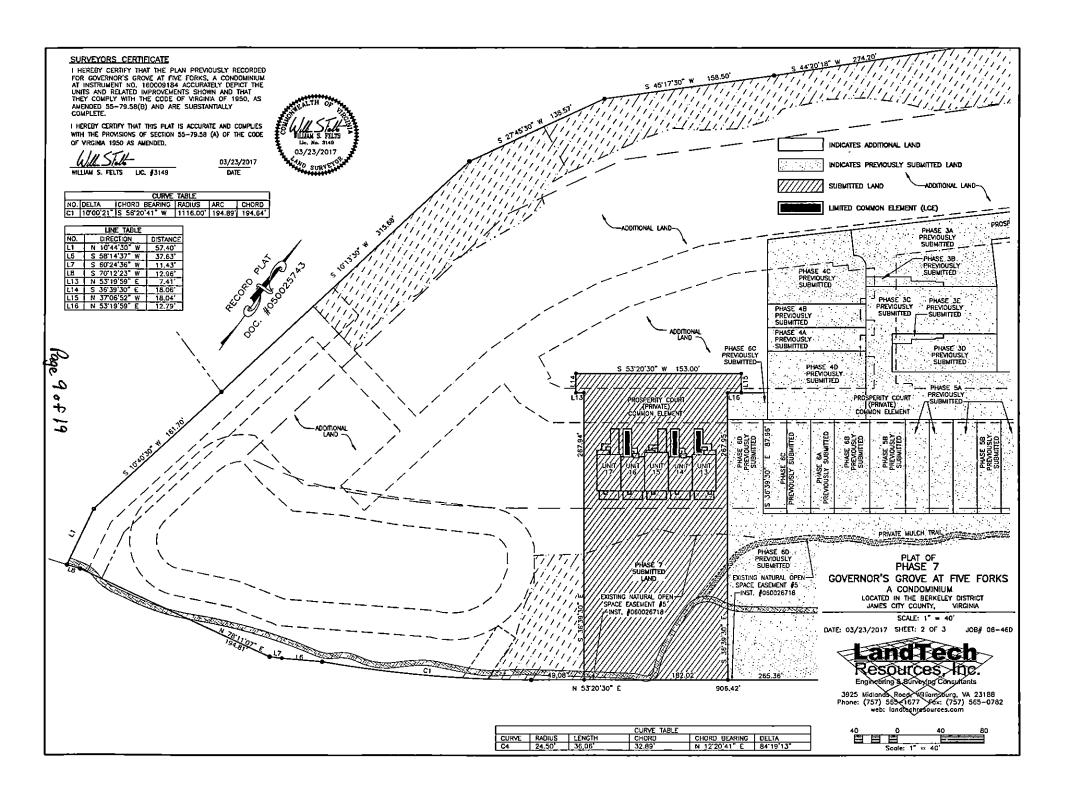
 7. PHASE 7 IS SUBMITTED LAND. THE REMAINING PROPERTY HAS BEEN PREMIOUSLY SUBMITTED OR IS ADDITIONAL LAND, ALL ADDITIONAL LAND AND ALL COMMON ELEMENTS ARE WITHDRAWASE LAND.
- ROOFERED COVENANTS, RESTRICTIONS, AND CONDITIONS AFFECTING THIS PROPERTY
 WAVE BEEN RECORDED AS INST. #050019045.
 THE LOCATION OF THE PRINATE WILLOH TRAIL AND THE ASPHALT MULTI-PURPOSE TRAIL
- ARE APPROXIMATE ONLY AND SUBJECT TO CHANGE.

CURVE TABLE										
NO.	DELTA	CHORO	BEARING	RADIUS	ARC	CHORD				
C1	0ELTA 10'00'21"	S 58'2	0'41" W	1116,00	194.89	194.64				

NO.	DIRECTION	DISTANCE
LI	N 10'44'30" W	57.40
12	S 2748'08 E	15.00*
L.3	N 62'11'52" E	52,25*
L4	N 73 15 18 E	18.75
1.5	S 53'20'30" W	17.63'_
16	S 58 14 37 W_	_37.63'
1.7	S 60'24'36" W	11.43
L8	S 70 12 23 W	12.96'_

LINE TABLE

100		. (3	10	00		200	300
					Ш			
	Ш			-				
		Т	Scole:	1	~ =	100		



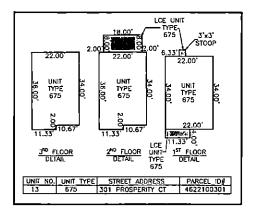
I HEREBY CERTIFY THAT THE PLAN PREVIOUSLY RECORDED FOR GOVERNOR'S GROVE AT FIVE FORKS, A CONDOMINIUM AT INSTRUMENT NO. 160009184 ACCURATELY DEPICT THE UNITS AND RELATED IMPROVEMENTS SHOWN AND THAT THEY COMPLY WITH THE CODE OF VIRGINIA OF 1950, AS AMENDED 55-79.58(B) AND ARE SUBSTANTIALLY

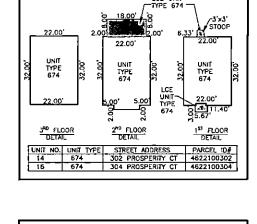
1 HEREBY CERTIFY THAT THIS PLAT IS ACCURATE AND COMPLES WITH THE PROVISIONS OF SECTION 55-79.58 (A) OF THE CODE OF VIRGINIA 1950 AS AMENDED.

WILLIAM S. FELTS LIC, \$3149

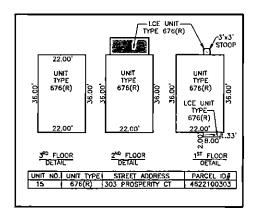
03/23/2017 DATE

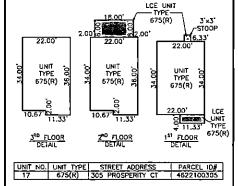






LCE UNIT





PLAT OF
PHASE 7
GOVERNOR'S GROVE AT FIVE FORKS
A CONDOMINIUM


LOCATED IN THE BERKELEY DISTRICT JAMES CITY COUNTY, VIRGINIA

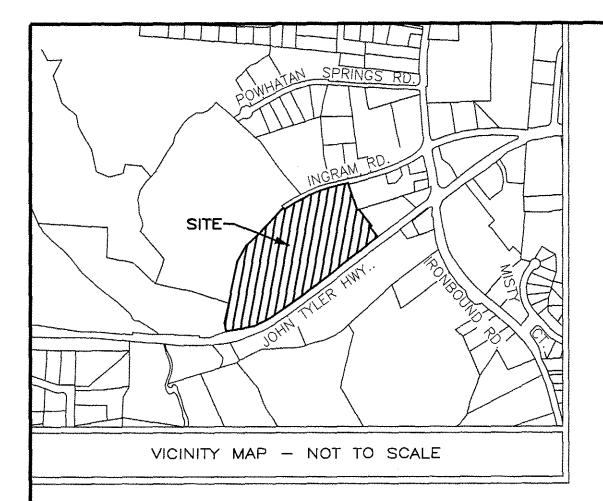
SCALE: 1" = 40'

DATE: 03/23/2017 SHEET: 3 OF 3 JOB# 06-460



3925 Midland's Roos Williamsburg, VA 23188 Phone: (757) 565-1677 Sec: (757) 565-0782 web: landlactureSources.com





I HEREBY CERTIFY THAT THE PLAN PREVIOUSLY RECORDED FOR GOVERNOR'S GROVE AT FIVE FORKS, A CONDOMINIUM AT INSTRUMENT NO. 160009184 ACCURATELY DEPICT THE UNITS AND RELATED IMPROVEMENTS SHOWN AND THAT THEY COMPLY WITH THE CODE OF VIRGINIA OF 1950, AS AMENDED 55-79.58(B) AND ARE SUBSTANTIALLY

I HEREBY CERTIFY THAT THIS PLAT IS ACCURATE AND COMPLIES WITH THE PROVISIONS OF SECTION 55-79.58 (A) OF THE CODE OF VIRGINIA 1950 AS AMENDED.

WILLIAM S. FELTS LIC. #3149

03/23/2017 DATE ILLIAM S. FELTS Lic. No. 3149

03/23/2017

N 55'37'23" E 89.69'

AREA TABLE **ACRES** PARCEL SQ. FT. PHASE 7 38,385 0.881 SUBMITTED LAND **PREVIOUSLY** 180,210 4.137 SUBMITTED LAND ADDITIONAL LAND 434,641 9.978 653,236 14.996 TOTAL

PLAT OF PHASE 7

GOVERNOR'S GROVE AT FIVE FORKS A CONDOMINIUM

LOCATED IN THE BERKELEY DISTRICT JAMES CITY COUNTY, VIRGINIA

DATE: 03/23/2017 SCALE: 1" = 100'JOB# 06-460 SHEET: 1 OF 3



Engineering & Surveying Consultants

3925 Midlands Road, Williamsburg, VA 23188 Phone: (757) 565-1677 Fax: (757) 565-0782 web: landtechresources.com

JCC Subdivision Agent &C Approval Not Required



SUBMITTED LAND



PREVIOUSLY SUBMITTED LAND

3 (Large/Small Plat(s) Recorded herewith as #_17000 6746 City of Williamsburg & County of James City Circuit Court: This PLAT was recorded on 3-30-2011

at 9:24 (AM)PM, PB — PG —

Document # 170006746

MONA A. FOLEY, CLERK

Mora A. Adeus

LINE TABLE								
NO.	DIRECTION	DISTANCE						
L1	N 10'44'30" W	57.40'						
L2	S 27*48'08" E	15.00'						
L3	N 62*11'52" E	52.25'						
_4	N 73°15'18" E	18.75'						
L5	S 53'20'30" W	17.63						
L6	S 58'14'37" W	37.63'						
L7	S 60'24'36" W	11.43'						
L8 _	S 70'12'23" W	12.96'						

S 53'20'30" W

GENERAL NOTES

- 1. THIS PLAT WAS PRODUCED WITHOUT A TITLE REPORT AND MAY NOT REFLECT ALL MATTERS AFFECTING PROPERTY.
- 2. THIS PROPERTY APPEARS TO FALL IN ZONE "X" AS SHOWN ON FLOOD INSURANCE RATE MAP 51095C0119D, DATED DECEMBER 16, 2015.
- 3. ALL UNITS TO BE SERVED BY PUBLIC WATER AND SEWER.
- 4. ALL LAND AND IMPROVEMENTS OUTSIDE OF BUILDINGS AND WITHIN PHASE LIMITS SHALL BE KNOWN AS COMMON ELEMENT EXCEPT FOR LIMITED COMMON ELEMENTS DESIGNATED ON PLAT AND BUILDING PLANS.
- 5. THIS PARCEL OF LAND WAS CONVEYED TO GOVERNOR'S GROVE AT FIVE FORKS, L.L.C. BY DEED RECORDED IN INSTRUMENT #070006512.
- 6. THE STREETS WITHIN THIS CONDOMINIUM SHALL BE KNOWN AS COMMON ELEMENT AND NOT A PUBLIC DEDICATED RIGHT-OF-WAY.
- 7. PHASE 7 IS SUBMITTED LAND. THE REMAINING PROPERTY HAS BEEN PREVIOUSLY SUBMITTED OR IS ADDITIONAL LAND. ALL ADDITIONAL LAND AND ALL COMMON ELEMENTS
- 8. PROFFERED COVENANTS, RESTRICTIONS, AND CONDITIONS AFFECTING THIS PROPERTY HAVE BEEN RECORDED AS INST. #050019045.
- 9. THE LOCATION OF THE PRIVATE MULCH TRAIL AND THE ASPHALT MULTI-PURPOSE TRAIL ARE APPROXIMATE ONLY AND SUBJECT TO CHANGE.

1	00		 (0			10	0		20	00	300
	<u> </u>	L	L		Sco	ale:	1"	_	100	j		

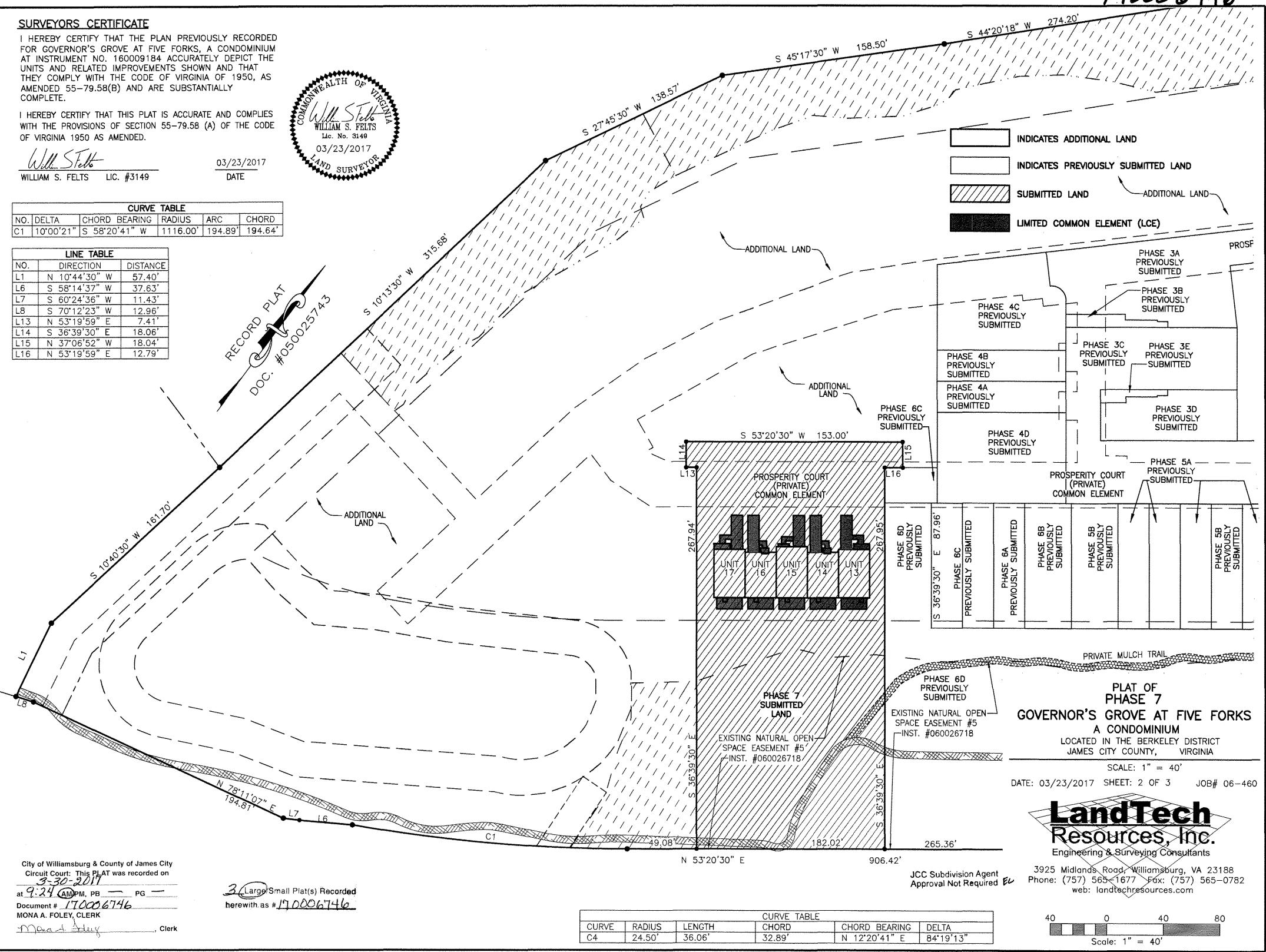
() 1C	00 20	00 30	00					
				<u>C1</u>	10°00'21" S	58'20'41" W	1116.00'	194.89	194.64

NO. DELTA

CURVE TABLE

CHORD

CHORD BEARING RADIUS ARC




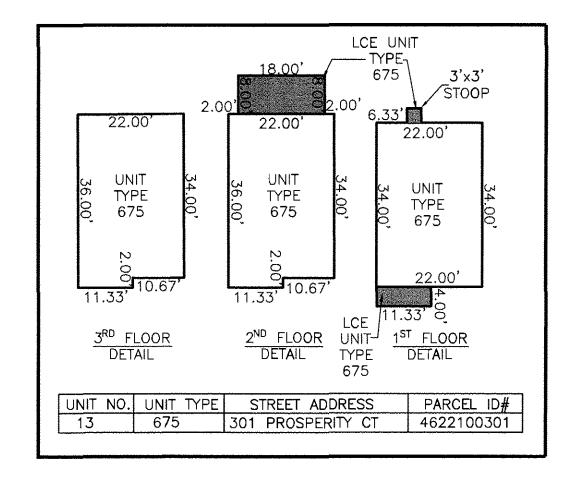
I HEREBY CERTIFY THAT THE PLAN PREVIOUSLY RECORDED FOR GOVERNOR'S GROVE AT FIVE FORKS, A CONDOMINIUM AT INSTRUMENT NO. 160009184 ACCURATELY DEPICT THE UNITS AND RELATED IMPROVEMENTS SHOWN AND THAT THEY COMPLY WITH THE CODE OF VIRGINIA OF 1950, AS AMENDED 55-79.58(B) AND ARE SUBSTANTIALLY COMPLETE.

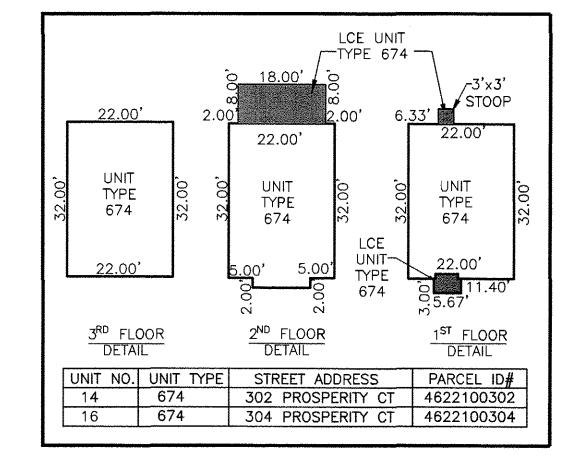
I HEREBY CERTIFY THAT THIS PLAT IS ACCURATE AND COMPLIES WITH THE PROVISIONS OF SECTION 55-79.58 (A) OF THE CODE OF VIRGINIA 1950 AS AMENDED.

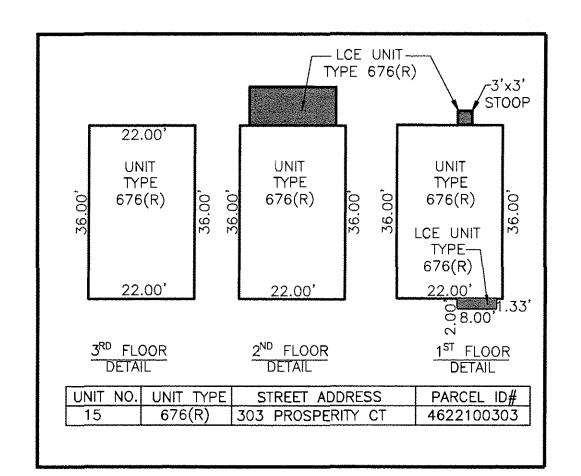
William S. FELTS LIC. #3149

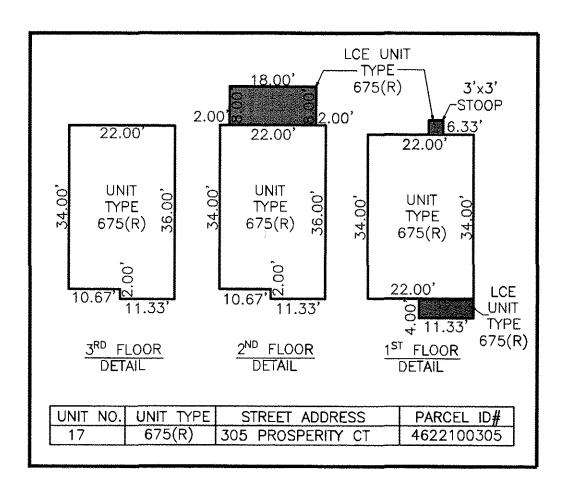
03/23/2017 DATE











Sarge/Small Plat(s) Recorded herewith as #190006746

City of Williamsburg & County of James City
Circuit Court: This PLAT was recorded on
3-30-2017

at 9:24 AMPM, PB PG

Document # 170006746

MONA A. FOLEY, CLERK

Clerk

City of Williamsburg & County of James City

Occupation of

PLAT OF PHASE 7 GOVERNOR'S GROVE AT FIVE FORKS A CONDOMINIUM

LOCATED IN THE BERKELEY DISTRICT JAMES CITY COUNTY, VIRGINIA

SCALE: 1" = 40'

DATE: 03/23/2017 SHEET: 3 OF 3 JOB# 06-460



3925 Midlands Road, Williamsburg, VA 23188
Phone: (757) 565-1677 Fax: (757) 565-0782
web: landtechresources.com

JCC Subdivision Agent Approval Not Required

