SUBDIVISION OF PARCEL 21-C

NEW TOWN BLOCK 21, SECTION 3 & SECTION 6

JAMESTOWN DISTRICT

ILLIAM S. FELTS Lic. No. 3149 07/13/2016

ND SURVE

JAMES CITY COUNTY

VIRGINIA

DATE: 07/13/2016

SCALE: 1"=50"

JOB # 14-290

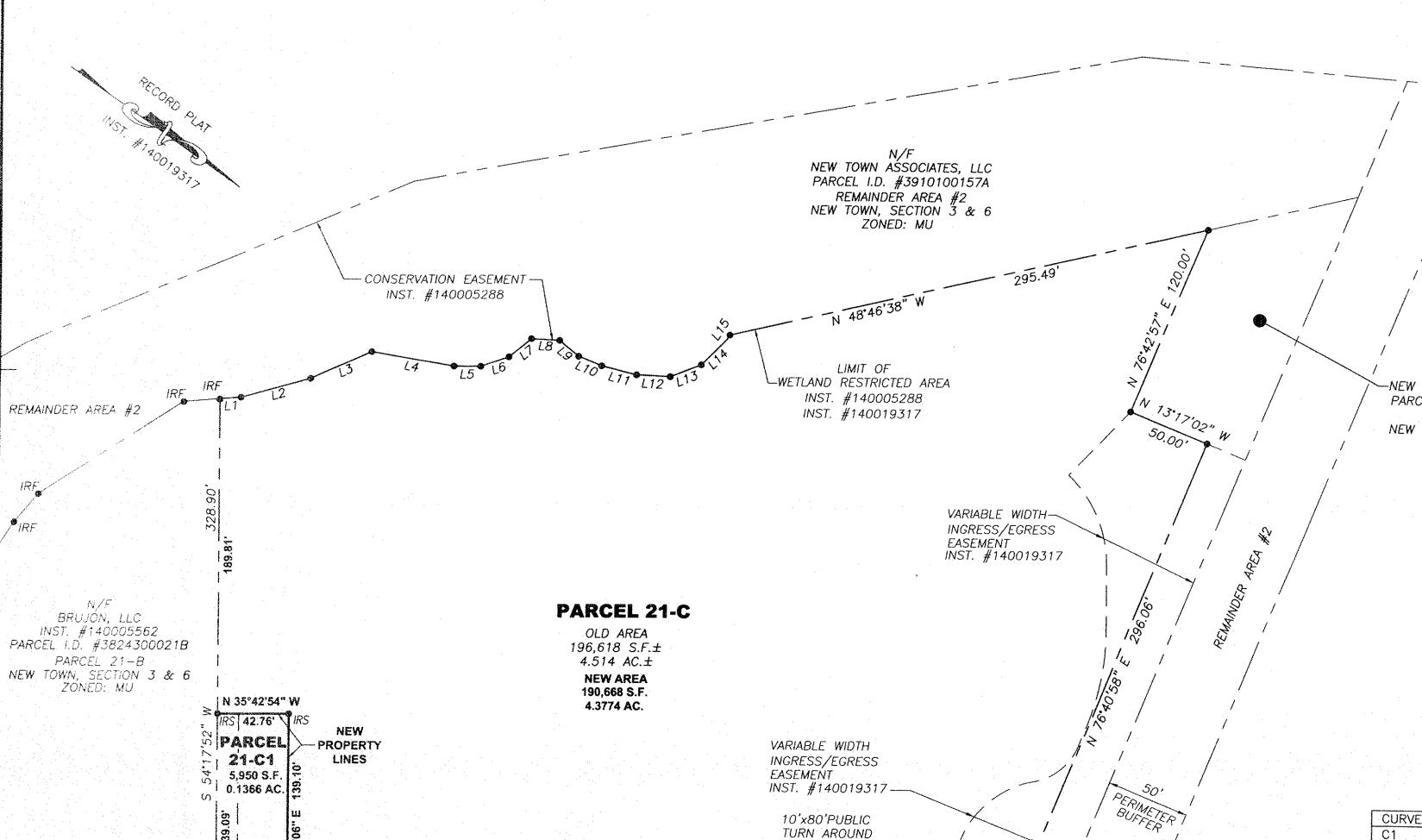


Surveying Engineering GPS

3925 Midlands Road, Williamsburg, Virginia 23188 Phone: (757) 565-1677 Fax: (757) 565-0782 web: landtechresources.com

SHEET 2 OF 2

JCC-S-0042-2015



30' PRIVATE UTILITY EASEMENT TO

BENEFIT PARCEL 21-C

DISCOVERY PARK BLVD

(74' PUBLIC R/W)

166.77

209.56

IRS

S 35'42'08" E

42.79

_5' COA UTILITY EASEMENT INST. #140019317

-C1

5' PEDESTRIAN

ACCOMMODATION

EASEMENT

INST. #140019317

5' COA OTLUTY EASEMENT

EX. 5'x20' UTILITY ESMT-(1.57. #150011747)

NF

10'x80'PUBLIC TURN AROUND EASEMENT

S 42°42'08" E 241.91'

INST. #140019317-

50

50

Scale: 1" = 50'

100

150

LEGEND

IRF = IRON ROD FOUND IRS = IRON ROD SET

NF = NAIL FOUND

PLAT REFERENCE: INST. #140019317

N/F -NEW TOWN ASSOCIATES, LLC PARCEL I.D. #3824300021A PARCEL 21-A
NEW TOWN, SECTION 3 & 6
ZONED: MU

	<u> </u>	
LINE	BEARING	DISTANCE
L1	N 39'56'18" W	12.68
L2	N 50'56'33" W	43.12
L3	N 59'27'04" W	39.98'
<u>L4</u>	N 25'51'34" W	50.23
L5	N 35 07 25" W	16.10'
L6	N 54'39'14" W	17.82
L7	N 74 55 44" W	17.38'
L8	N 32'40'23" W	16.97
L9	N 04'06'58" E	14.93'
L10	N 13'03'42" W	14.93'
L11	N 21'39'02" W	21.72'
L12	N 33'24'00" W	20.36
L13	N 56'42'04" W	20.03'
L14	N 80°40'13" W	21.50'
L15	S 86'54'46" W	3.53'

CURVE	RADIUS	ARC	CHORD	CHORD BEARING	DELTA
C1	263,00'	32.13	32.11'		7'00'00"

2 Large/Small Plat(d) Recorded

STATE OF VIRGINIA. JAMES CITY COUNTY

THIS PLAT WAS PRESENTED AND ADMITTED TO RECORD AS THE LAW DIRECTS AT 3:06 pm

INSTRUMENT # 160020570

TESTE MONA A FOLEY, CLERK Elizabeth O' Connor DC

JAMESTOWN DISTRICT

DATE: 07/13/2016

SUBDIVISION OF PARCEL 21-C NEW TOWN

BLOCK 21, SECTION 3 & SECTION 6

Surveying Engineering GPS

3925 Midlands Road, Williamsburg, Virginia 23188

Phone: (757) 565-1677 Fax: (757) 565-0782

web: landtechresources.com

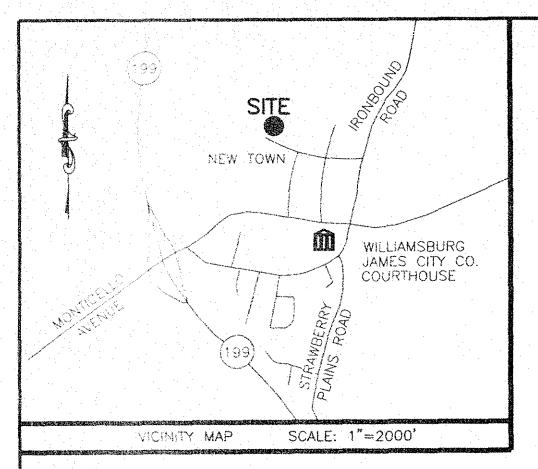
SHEET 1 OF 2

JCC-S-0042-2015

JAMES CITY COUNTY

- VIRGINIA

JOB # 14-290



OWNERS CERTIFICATE: DPP WEST, LLC

THE SUBDIVISION OF THE PROPERTY AS SHOWN ON THIS PLAT IS WITH FREE CONSENT AND IN ACCORDANCE WITH THE DESIRES OF THE UNDERSIGNED OWNERS, PROPRIETORS AND OR TRUSTEES.

hm3cm NAME PRINTED SIGNATURE

CERTIFICATE OF NOTARIZATION

STATE OF VIRGINIA CITY/COUNTY OF Clames City 1, Ilonka G Dazarelo, A NOTARY PUBLIC IN AND FOR THE CITY/COUNTY AND STATE AFORESAID, DO HEREBY CERTIFY THAT THE PERSONS WHOSE NAMES ARE SIGNED TO THE FOREGOING WRITING HAS ACKNOWLEDGED THE SAME BEFORE ME IN THE CITY/COUNTY AFORESAID. GIVEN UNDER MY HAND THIS 35th DAY OF August MY COMMISSION EXPIRES 3/3/1/20 MY COMMISSION EXPIRES

NOTARY PLIBER llonka Gobel Dazevedo Commonwealth of Virginia 7696066 REGISTRATION NO. . Commission No. 7696066 My Commission Expires 3/31/2020

CERTIFICATE OF SOURCE OF TILE

THIS IS TO CERTIFY THAT THE LAND EMBRACED IN THIS SUBDIVISION STANDS IN THE NAME OF DPP WEST, LLC AND WAS ACQUIRED FROM NEW TOWN ASSOCIATES, LLC BY THAT CERTAIN DEED DATED NOVEMBER 20, 2014 AND RECORDED IN THE CLERK'S OFFICE OF THE CIRCUIT COURT OF JAMES CITY COUNTY, VIRGINIA AS INSTRUMENT NO. 140019317

CERTIFICATE OF APPROVAL

THIS SUBDIVISION IS APPROVED BY THE UNDERSIGNED IN ACCORDANCE WITH WITH EXISTING SUBDIVISION REGULATIONS AND MAY BE ADMITTED TO RECORD.

10/12/16 DATE

Ellen Cook SUBDIVISION AGENT OF JAMES CITY COUNTY

Notary Public


ENGINEERS OR SURVEYORS CERTIFICATE

I HEREBY CERTIFY THAT TO THE BEST OF MY KNOWLEDGE OR BELIEF, THIS PLAT COMPLIES WITH ALL OF THE REQUIREMENTS OF THE BOARD OF SUPERVISORS AND ORDINANCES OF THE COUNTY OF JAMES CITY, VIRGINIA, REGARDING THE PLATTING OF SUBDIVISIONS WITHIN THE COUNTY.

07/13/2016

DATE

WILLIAM S. FELTS, L.S. 3149



GENERAL NOTES

- 1. THIS PLAT WAS PRODUCED WITHOUT THE BENEFIT OF A TITLE REPORT.
- 2. WETLANDS, IF ANY, WERE NOT RESEARCHED OR LOCATED FOR THIS PLAT.
- 3. THIS FIRM MADE NO ATTEMPT TO LOCATED UNDERGROUND UTILITIES.
- 4. ALL LOTS ARE SERVED BY PUBLIC WATER AND SEWER.
- 5. ALL NEW UTILITIES SHALL BE PLACED UNDERGROUND.
- 6. PARCEL LIES IN FIRM ZONE "X"ACCORDING TO FLOOD INSURANCE RATE MAP #51095C0136D DATED 03-28-2014 (PRELIMINARY).
- 7. THIS PROPERTY DOES NOT FALL WITHIN THE RPA.
- 8. UNLESS OTHERWISE NOTED, ALL DRAINAGE EASEMENTS DESIGNATED ON THIS PLAT SHALL REMAIN PRIVATE.
- 9. ANY EXISTING UNUSED WELLS SHALL BE ABANDONED IN ACCORDANCE WITH STATE PRIVATE WELL REGULATIONS AND JAMES CITY COUNTY CODE.
- 8. WETLANDS AND LAND WITHIN RESOURCE PROTECTION AREA SHALL REMAIN IN A NATURAL UNDISTURBED STATE EXCEPT FOR THOSE ACTIVITIES PERMITTED BY SEC. 23-7 OF THE JAMES CITY COUNTY CODE.
- 9. MONUMENTS SHALL BE SET IN ACCORDANCE WITH SECTIONS 19-34 THROUGH 19-36 OF THE COUNTY CODE. SUBSEQUENT TO COMPLETION OF ALL IMPROVEMENTS, BUT PRIOR TO FINAL RELEASE OF SURETY FOR A SUBDIVISION OR ANY PART THEREOF, THE SUBDIVIDER SHALL PROVIDE TO THE AGENT A SURVEYOR'S CERTIFICATE THAT THE MONUMENTS AS SHOWN ON THE RECORD PLAT HAVE BEEN INSTALLED, WERE PROPERLY SET, ARE PROPERLY ALIGNED, AND ARE UNDAMAGED. THE PROVISION OF THE CERTIFICATION SHALL BE WITHIN SIX MONTHS OF PLAT APPROVAL, UNLESS OTHERWISE ARRANGED IN ADVANCE, IN WRITING, WITH THE AGENT.
- 10. EASEMENTS DENOTED AS JCSA UTILITY EASEMENTS ARE FOR THE EXCLUSIVE USE OF THE JAMES CITY SERVICE AUTHORITY AND THE PROPERTY OWNER. OTHER UTILITY SERVICE PROVIDERS DESIRING TO USE THESE EASEMENTS WITH THE EXCEPTION OF PERPENDICULAR UTILITY CROSSINGS MUST OBTAIN AUTHORIZATION FOR ACCESS AND USE FROM JCSA AND THE PROPERTY OWNER, ADDITIONALLY, JCSA SHALL NOT BE HELD RESPONSIBLE FOR ANY DAMAGE TO IMPROVEMENTS WITHIN THIS EASEMENT, FROM ANY CAUSE.
- 11. THIS PLAT WAS APPROVED BY THE NEW TOWN DESIGN REVIEW BOARD ON OCTOBER 12, 2015.
- 12. BASED ON WHAT RESEARCH THAT WAS PERFORMED BY THIS FIRM, THERE APPEAR TO BE NO. MAPPED DAM BREAK INUNDATION ZONES AFFECTING THIS PROPERTY. THERE DOES NOT APPEAR TO BE ANY DCR INVENTORIED DAMS ON OR UPLAND OF THE PARCEL SHOWN HEREON.
- 13. PER CURRENT OWNER: PARCEL 21-C1 IS TO BE CONVEYED TO NEW TOWN ASSOCIATES AND THEY WILL CONVEY IT TO THE NEW TOWN COMMERCIAL OWNERS ASSOCIATION.

AREA TABULATION

EXISTING PARCEL 21-C = 196,618 S.F. / 4.514 AC.

NEW PARCEL 21-C = 190,668 S.F. / 4.3774 AC. NEW PARCEL 21-C-1 = 5,950 S.F. / 0.1366 AC. 196,618 S.F. / 4.514 AC. TOTAL AREA =

PROPERTY INFORMATION

PARCEL ID: PARCEL ID #3824300021C

ZONING DISTRICT: MU (MIXED USE) w/ PROFFERS

DESIGN GUIDELINES AND MASTER PLAN

PER Z-0005-2004/MP-0005-2004 & Z-0007-2006

THERE ARE NO BUILDING SETBACKS REQUIRED PER THE ZONING ORDNANCE FOR MU, MIXED USE ZONED PROPERTY BUT REFER TO THE NEW TOWN PROFFERS DESIGN GUIDELINES AND/OR PROPERTY OWNER ASSOCIATION COVENANTS FOR BUILDING REQUIREMENTS. THE JCC PLANNING COMMISSION GRANTED A UNIVERSAL WAIVER TO THE 50' FRONT SETBACK REQUIREMENT ON JUNE 5, 2006 FOR STRUCTURES ALONG DISCOVERY PARK BLVD., PROVIDED THAT PROPOSALS ARE IN ACCORDANCE WITH THE NEW TOWN DESIGN GUIDELINES.

EXISTING ADDRESS: #5501 DISCOVERY PARK BLVD. WILLIAMSBURG, VIRGINIA 23188

∠ Large/S=eii Piat(s) Recorded horowith as # 160020570

STATE OF VIRGINIA. JAMES CITY COUNTY

IN THE CLERKS OFFICE OF THE CIRCUIT COURT FOR THE COUNTY OF JAMES CITY THIS 9 DAY OF November, 2016. THIS PLAT WAS PRESENTED AND ADMITTED TO RECORD AS THE LAW DIRECTS AT 3:06pm

INSTRUMENT # 160020570

MONA A. FOLEY, CLERK

Elizabeth Connor DC