FORD'S COLONY

Scale: 1" = 2000'

OWNER'S CERTIFICATE (FOR LOT 71 AND LOT 72) THIS BOUNDARY LINE EXTINGUISHMENT AS SHOWN ON THIS PLAT IS WITH THE FREE CONSENT AND IN ACCORDANCE WITH THE DESIRE OF THE UNDERSIGNED OWNERS, PROPRIETORS AND OR TRUSTEES. DREW R. MULHARE, FOR REALTEC INCORPORATED CERTIFICATE OF NOTARIZATION STATE OF VIRGINIA CITY/COUNTY OF GLARY CITY I, PUNCE D- Callis
A NOTARY PUBLIC IN AND FOR THE CITY/COUNTY AND STATE AFORESAID, DO
HEREBY CERTIFY THAT THE PERSON WHOSE NAME IS SIGNED TO THE
FOREGOING WRITING HAVE ACKNOWLEDGED THE SAME BEFORE ME IN THE
CITY/COUNTY AFORESAID, GIVEN UNDER MY NAME THIS DAY OF

JULY 1996. MY COMMISSION EXPIRES 0-31-97 Panela Dawn Callio CERTIFICATION OF SOURCE OF TITLE TITLE TO THE LAND SHOWN HEREON IS VESTED IN REALTEC INCORPORATED, SUCCESSOR BY MERGER TO FORD'S COLONY AT WILLIAMSBURG, INC., BY DEED DATED DECEMBER 19, 1986, AND RECORDED IN THE OFFICE OF THE CLERK OF THE CIRCUIT COURT OF THE COUNTY OF JAMES CITY IN DEED BOOK 324 AT PAGE 394. ENGINEER OR SURVEYOR'S CERTIFICATE I HEREBY CERTIFY THAT TO THE BEST OF MY KNOWLEDGE OR BELIEF, THIS PLAT COMPLIES WITH ALL OF THE REQUIREMENTS OF THE BOARD OF SUPERVISORS AND ORDINANCES OF THE COUNTY OF JAMES CITY, VIRGINIA, REGARDING THE PLATTING OF SUBDIVISIONS WITHIN THE COUNTY. 6-28-96 G.T. WILSON, JR. DATE CERTIFICATE OF APPROVAL THIS LOT LINE EXTINGUISHMENT IS APPROVED BY THE UNDERSIGNED IN ACCORDANCE WITH EXISTING SUBDIVISION REGULATIONS AND MAY BE ADMITTED ,TO RECORD SUBDIVISION AGENT OF JAMES CITY COUNTY 1. PROPERTY IS ZONED RESIDENTIAL FLANNED COMMUNITY, R--4.

2. LOTS ARE PROVIDED WITH WATER AND SEWER SERVICES BY THE

3. FOR THE PURPOSE OF COMPLIANCE WITH BUILDING LOCATION REQUIREMENTS PURSUANT TO SECTION 20-218 OF THE JAMES

CITY ZONING ORDINANCE, BUILDING RESTRICTION LINES, CONSTRUCTION

AREA LIMITS, AND SETBACK LINES REFFERED TO THEREIN ARE HEREBY COINCIDENT WITH THE PROPERTY LINES. OWNERS AND BUILDERS ARE REFERRED TO THE "DECLARATION OF PROTECTIVE COVENANTS, AND THE SUPPLEMENTAL DECLARATION OF PROTECTIVE

FOR ADDITIONAL BUILDING RESTRICTIONS IMPOSED BY THE DEVELOPER

COVENANTS, SECTION IX-A, FORD'S COLONY AT WILLIAMSBURG"

CHAIRMAN, BOARD OF DIRECTORS FOR JAMES CITY SERVICE AUTHORITY CERTIFICATE OF NOTARIZATION STATE OF VIRGINIA GATY/COUNTY OF James City A NOTARY PUBLIC IN AND FOR THE CHTY/COUNTY AND STATE AFORESAID, DO HEREBY CERTIFY THAT THE PERSON WHOSE NAME IS SIGNED TO THE FOREGOING WRITING HAVE ACKNOWLEDGED THE SAME BEFORE ME IN THE PHY/COUNTY AFORESAID. GIVEN UNDLY MY NAME THIS 1346 DAY OF Quaut., 1996. MY COMMISSION EXPIRES OCTOBER31, 1997. FORD'S COLONY SECTION IX-A LOT 73

SIGNATURE LELY 50' R/W Δ=129'12'52" R=50.00PROPERTY LINE AND JCSA UTILITY EASEMENT L=112.75 TO BE EXTINGUISHED T=105.33 WITH THE RECORDATION C = 90.34CB=N63°35'45"E

OWNER'S CERTIFICATE (FOR JCSA EASEMENT)

OWNERS, PROPRIETORS AND OR TRUSTEES.

OF THIS PLAT

-20' JCSA

EASEMENT

UTILITY

FORMER LOT 72

30,032 S.F.

0.689 AC.

THE EASEMENT EXTINGUISHMENT AS SHOWN ON THIS PLAT IS WITH THE

Mary Frances Rieger

FREE CONSENT AND IN ACCORDANCE WITH THE DESIRE, OF THE UNDERSIGNED

FORD'S COLONY SECTION IX--A LOT 70

-NATURAL OPEN SPACE AND SCENIC EASEMENT

30,266 S.F.

FORMER LOT 71 0.695 AC.

NEW LOT 71

60,298-5.F

_1.384 AC.

1 MARY FRANCES KIEGER

GREENWAY # 5

PLAT RECORDED IN P.B. NO. 65 PAGE //

NEW LOT 71 IS FORMER LOT 71 AND LOT 72 AS RECORDED ON MARCH 15, 1996, IN PLAT BOOK 63, AT PAGES 84 AND 85, AND IN DEED BOOK 778, AT PAGE 128.

S 62'27'00"


ilus sua


GRAPHIC SCALE 50' 50' 100' SCALE: 1" == 50'

CONSULTING ENGINEERS

OR HIS ASSIGNS.

5248 Olde Towne Road, Suite 1 Williamsburg, Virginia 23188 (804) 253-0040 Fax (804) 220-8994






VMB CLJ Scale 1"=50' JUNE, 1996 Project No. 5652 Drawing No. 1 OF 1

30 604

BOUNDARY LINE EXTINGUISHMENT LOTS 71 AND 72 FORD'S COLONY WILLIAMSBURG SECTION IX-A JAMES CITY COUNTY VIKCINIA BERKELEY DISTRICT

LOCATION MAP



JAMES CITY SERVICE AUTHORITY.