

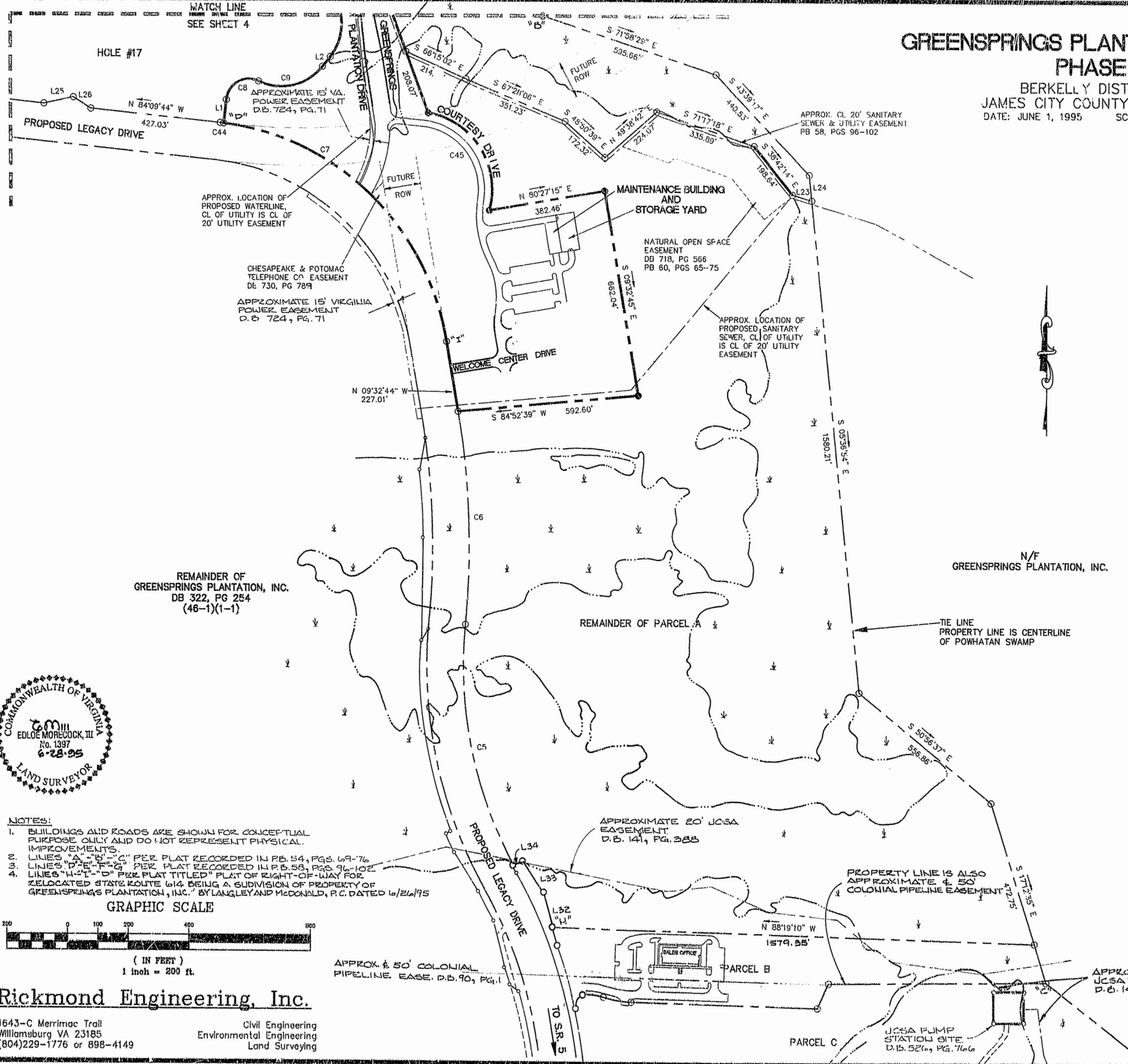


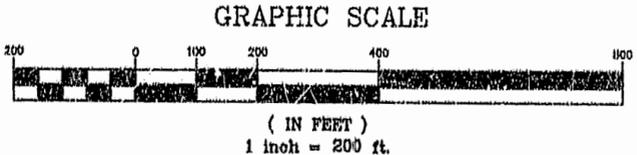
WATCH LINE  
SEE SHEET 4

# GREENSPRINGS PLANTATION RESORT PHASE I

BERKELLY DISTRICT  
JAMES CITY COUNTY, VIRGINIA  
DATE: JUNE 1, 1995 SCALE: 1"=200'



**NOTES:**  
 1. BUILDINGS AND ROADS ARE SHOWN FOR CONCEPTUAL PURPOSE ONLY AND DO NOT REPRESENT PHYSICAL IMPROVEMENTS.  
 2. LINES "A", "B", "C" PER PLAT RECORDED IN P.B. 54, PGS. 69-76  
 3. LINES "D", "E", "F", "G" PER PLAT RECORDED IN P.B. 58, PGS. 96-102  
 4. LINES "H", "I", "J" PER PLAT TITLED "PLAT OF RIGHT-OF-WAY FOR RELOCATED STATE ROUTE 614, BEING A SUBDIVISION OF PROPERTY OF GREENSPRINGS PLANTATION, INC." BY LANGLEY AND McDONALD, P.C. DATED 6/26/95



**Rickmond Engineering, Inc.**  
 1643-C Merrimac Trail  
 Williamsburg VA 23185  
 (804)229-1776 or 898-4149  
 Civil Engineering  
 Environmental Engineering  
 Land Surveying

1:47 p.m.  
 Recorded 1st day of Aug, 1995  
 D.B. No. 747 pages 96-9  
 Clerk