	OWNER'S CERTIFICATE THE PROPERTY LINE ADJUSTMENT AND EXTINGUISHING OF EXISTING PROPERTY LINES OF LOT 8 AND LOT 13 SHOWN ON THIS PLAT AND KNOW AS EAGLE TREE FARMS.INC. IS WITH FREE CONSENT AND IN ACCORDANCE WITH THE DESIRES OF THE UNDERSIGNED OWNERS.PROPRIETORS AND OR TRUSTEES. 7/19/35 DATE PRES.EAGLETREE FARM INC. DATE
	DATE
•	CERTIFICATE OF NOTARIZATION STATE OF VIRGINIA CITY/GOUNTY OF W. W. J., A NOTARY PUBLIC IN AND FOR THE CITY/GOUNTY AND STATE AFCRESAID, DO HEREBY CERTIFY THAT THE PERSON(S) WHOSE NAMES ARE SIGNED TO THE FOREGOING WRITING HAVE ACKNOWLEDGED THE SAME BEFORE ME IN THE CITY/COUNTY AFORESAID, GIVEN UNDER MY HAND THIS 1911. DAY OF 19 15 MY COMMISSION EXPIRES NOTARY PUBLIC
	CERTIFICATE OF SOURCE OF TITLE THE PROPERTY SHOWN ON THIS PLAT WAS CONVEYED BY ROBERT P. & ELAINE L. FARKAS TO EAGLE TREE FARMS, INC. BY DEED DATED 08/01/1990 AND RECORDED IN THE OFFICE OF THE CLERK OF CIRCUIT COURT OF THE COUNTY OF JAMES CITY IN DEED BOOK 484 PAGE 307.
	ENGINEERS OR SURVEYOR'S CERTIFICATE I HEREBY CERTIFY THAT TO THE BEST OF MY KNOWLEDGE OR BELIEF, THIS PLAT COMPLIES WITH ALL OF THE REQUIREMENTS OF THE BOARD OF SUPERVISORS AND ORDINANCES OF THE COUNTY OF JAMES CITY, VIRGINIA, REGARDING THE PLATTING OF SUBDIVISIONS WITHIN THE COUNTY.

Thomas C. 7-17-95 DATE THOMAS C: SUBLETT L.S.#1886 CERTIFICATE OF APPROVAL

THIS SUBDIVISION IS APPROVED BY THE UNDERSIGNED IN ACCORDANCE WITH WITH EXISTING SUBDIVISION REGULATIONS AND MAY BE ADMITTED TO RECORD. VIRGINIA DEPARTMENT OF TRANSPORTATION VIRGINIA DEPARTMENT OF HEALTH STATE OF VIRGINIA, JAMES CITY COUNTY

IN THE CLERK'S OFFICE OF THE CIRCUIT COURT FOR THE COUNTY OF

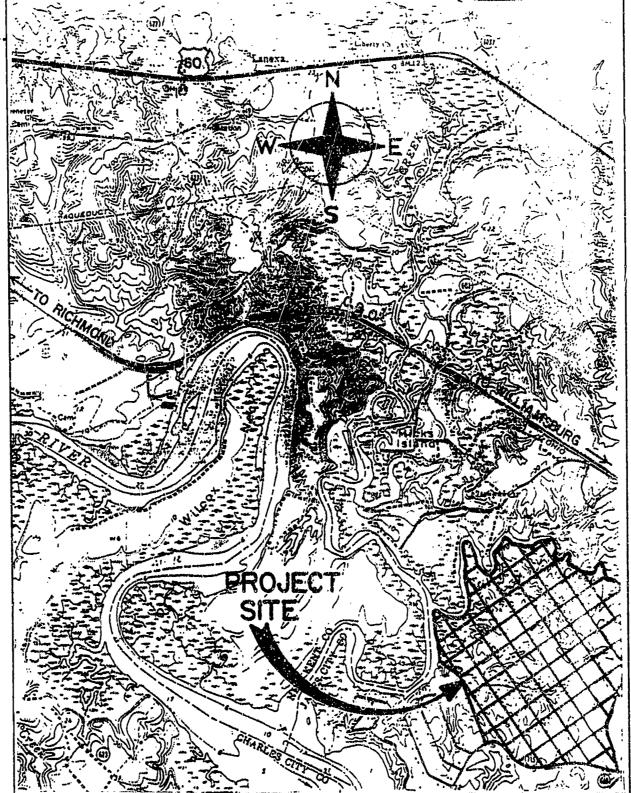
JAMES CITY THE 3 DAY OF

THIS MAP WAS PRESENTED AND ADMITTED TO BECORD AS THE LAW

DIRECTS IN PLAT BOOK PAGE 31 4 3 CLERK

BY

CLERK




LOCATION MAP SCALE= 1"= 2000'

R/W CURVE DATA

	,													
NO.		Δ		R	L	T	С	CB						
3	26*	39'	30"	1939.86'	902.58'	459.61'	894.46'	N 82° 13′ 53″ W						
														
}														

LOT CURVE DATA

NO.	Δ	R	L	T	С	CB
13	22* 56' 55"	1939.86'	776.97'			S 81° 41' 57" E
8	02' 23' 14"	1939.86'	80.82	40.42	80.81	S 85° 37′ 59″ W
	i					
			<u> </u>		,	
		 				
		1				
	NO. 13 8	13 22' 56' 55"	13 22 56 55 1939.86		13 22 56 55 1939.86 776.97 393.77	13 22 56 55 1939.86 776.97 393.77 771.79



C Q Ū




ENGINEERS · ARCHITECTS · SURVEYORS INTERIOR DESIGNERS PLANNERS

PO. BOX 3505 WILLIAMSBURG, VIRGINIA 23187 (804)253-0673 (804)874-5015

DATE JULY 17, 1995 DESIGNED TOS

DRAWN LBA

SCALE AS NOTED



DB 60/56-57

REF. DB 484/307 DB 660/603 PB 55/61 PB 56/40 PB 58/66-67 FB 158; PG.

FB 153; PG. 77 FB 164; PG.18 VDOT PLAN 0715-047-145,M-501 PROPERTY LINE ADJUSTMENT AND EXTINGUISHMENT LOTS 8 & 13

EAGLE TREE FARMS, INC.

STONEHOUSE DISTRICT JAMES CITY COUNTY VIRGINIA