RECORD AS THE LAW DIRECTS. @ 1 23 (AM/PM

INSTRUMENT # _ 213743

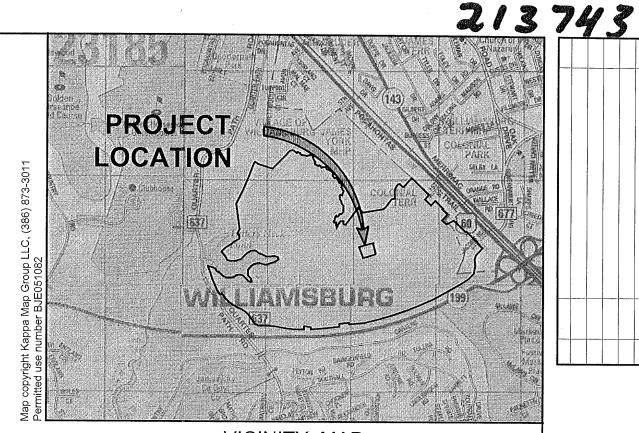
MONA A. FOLEY, CLERK

GENERAL NOTES


- 1. ALL UTILITIES SHALL BE INSTALLED UNDERGROUND.
- 2. BASED ON THE FEMA FLOOD INSURANCE RATE MAP FOR THE CITY OF WILLIAMSBURG THIS PROPERTY IS IN FLOOD ZONE "X" AS SHOWN ON MAP NUMBER 51095C0143D, PANEL 143 OF 237, FOR COMMUNITY NUMBER 510294, DATED 12/16/2015 OF THE FLOOD INSURANCE RATE MAPS FOR THE CITY OF WILLIAMSBURG, VIRGINIA. ZONE "X" IS DEFINED AS AREAS DETERMINED TO BE OUTSIDE THE 0.2% ANNUAL CHANCE FLOODPLAIN.
- 3. THE SUBJECT PROPERTIES AND THEIR ADDRESSES ARE AS FOLLOWS:

TAX MAP NUMBER	<u>ADDRESS</u>
590-03-2B-71	#1537 GREEN HILL STREET, WILLIAMSBURG, VIRGINIA, 23185.
590-03-2B-72	#1525 GREEN HILL STREET, WILLIAMSBURG, VIRGINIA, 23185.
590-03-2B-73	#1513 GREEN HILL STREET, WILLIAMSBURG, VIRGINIA, 23185.
590-03-2B-74	#1512 GREEN HILL STREET, WILLIAMSBURG, VIRGINIA, 23185.
590-03-2B-75	#1524 GREEN HILL STREET, WILLIAMSBURG, VIRGINIA, 23185.
590-03-2B-76	#1536 GREEN HILL STREET, WILLIAMSBURG, VIRGINIA, 23185.
590-03-2B-122	#1500 GREEN HILL STREET, WILLIAMSBURG, VIRGINIA, 23185.
590-03-2B-123	#1501 GREEN HILL STREET, WILLIAMSBURG, VIRGINIA, 23185.

- 4. THE PROPERTY IS CURRENTLY ZONED ED ECONOMIC DEVELOPMENT DISTRICT CONDITIONAL WITH PROFFERS.
- 5. LOTS TO BE SERVED BY PUBLIC WATER AND SEWER.
- 6. THIS PLAT IS BASED ON RECORD DOCUMENTS AND WAS PREPARED WITHOUT THE BENEFIT OF A CURRENT TITLE REPORT. THIS PROPERTY IS SUBJECT TO EASEMENTS, SERVITUDE, AND COVENANTS OF RECORD.
- 7. THE PROPERTIES ARE LOCATED WITHIN THE CHESAPEAKE BAY PRESERVATION AREA. THE PROPERTIES ARE LOCATED OUTSIDE THE RPA AND PARTIALLY INSIDE THE RMA AS DEFINED BY THE CITY OF WILLIAMSBURG ORDINANCE FOR THE PRESERVATION OF THE CHESAPEAKE BAY.
- 8. SEE PLATS RECORDED AS INSTRUMENT #173159 AND INSTRUMENT #210524 FOR ADDITIONAL INFORMATION IN REFERENCE TO THE DEVELOPMENT OF THE PROPERTIES.




VICINITY MAP (Approximate Scale: 1"=2000')



AREA TABULATION

OLD AREA OF LOT 71 OLD AREA OF LOT 72 OLD AREA OF LOT 73 OLD AREA OF LOT 123	2,753 S.F.± 2,925 S.F.± 2,956 S.F.± 3,800 S.F.±	0.063 AC.± 0.067 AC.± 0.068 AC.± 0.087 AC.±
AREA OF LOT 71A	12,434 S.F.±	0.285 AC.±
OLD AREA OF LOT 74 OLD AREA OF LOT 75 OLD AREA OF LOT 76 OLD AREA OF LOT 122	3,038 S.F.± 2,995 S.F.± 2,807 S.F.± 3,890 S.F.±	0.070 AC.± 0.069 AC.± 0.064 AC.± 0.089 AC.±
AREA OF LOT 74A	12,730 S.F.±	0.292 AC.±



Project Contacts: Project Number: 1"=20' 06/22/2021 Sheet Number

1 OF 2