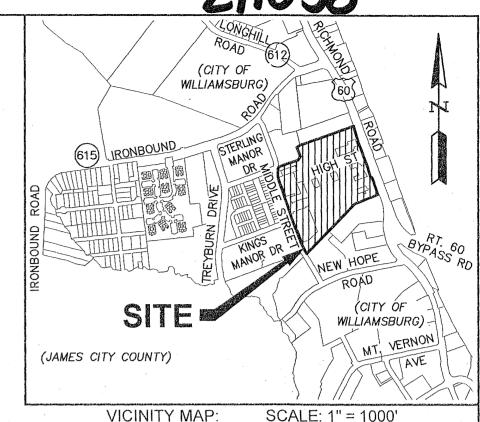



GRAPHIC SCALE 200' SCALE: 1" = 100'PARCEL G-1 755,083 SQ. FT. 17.333 ACRES HIGH STREET SHOPS, LLC & RCS - HIGH STREET TIC, LLC INSTRUMENT #175068 INSTRUMENT #173572 INSTRUMENT #071835 (PLAT) PARCEL # 373-0C-00-G1 #1430 HIGH STREET




CONDOMINIUM NOTES:

- 1. THE PROPERTY AS SHOWN HEREON, BEING ALL OF PARCEL G-1, SITUATED IN THE CITY OF WILLIAMSBURG, VIRGINIA, SHOWN TO CONTAIN 17.333 ACRES MORE OR LESS, AS SHOWN ON THE PLAT PREPARED BY WOOLPERT, INC., DATED SEPTEMBER 25, 2006, ENTITLED "RESUBDIVISION OF PROPERTY OF WILLIAMSBURG HIGH STREET HOLDINGS, LLC, RESIDUAL PARCEL 2 AND CITY OF VIRGINIA,
- C2, G2 & G3, (INSTR. NO. 061743) WILLIAMSBURG, VIRGINIA" RECORDED AS INSTRUMENT NO. 071835 IN THE CLERK'S OFFICE OF THE CITY OF WILLIAMSBURG AND COUNTY OF JAMES CITY, VIRGINIA ("LAND RECORDS"), IS HEREBY SUBJECTED TO THE CONDOMINIUM REGIME FOR HIGH STREET CONDOMINIUM ("CONDOMINIUM") IN ACCORDANCE WITH THE VIRGINIA CONDOMINIUM ACT, TITLE 55.1, SUBTITLE IV, CHAPTER 19, §55.1-1900 ET SEQ. OF THE CODE OF VIRGINIA, 1950 EDITION, AS AMENDED.
- THE DIMENSIONS OF THE UNITS SHOWN ON THESE CONDOMINIUM PLATS ARE BASED ON THE UNIT BOUNDARIES AS DESCRIBED IN THE DECLARATION, AND REFLECT THE FIELD MEASURED DIMENSIONS
- EACH UNIT SHALL CONSIST OF A THREE-DIMENSIONAL SPACE AS DEFINED IN THE DECLARATION OF CONDOMINIUM FOR THE CONDOMINIUM. THERE ARE PRESENTLY TWELVE (12) UNITS WITHIN THE CONDOMINIUM.
- 4. THE ELEVATIONS SHOWN HEREON ARE BASED ON NAVD1988 DATUM.
- C.E. = COMMON ELEMENTS MEANS ALL PORTIONS OF THE PROPERTY LOCATED OUTSIDE OF THE UNITS, EXCLUDING LIMITED COMMON ELEMENTS, AS DESIGNATED AND SHOWN ON THE PLAT.
- 6. L.C.E. = LIMITED COMMON ELEMENTS MEANS THOSE PORTIONS OF THE PROPERTY LOCATED OUTSIDE OF THE UNITS FOR THE EXCLUSIVE USE OF CERTAIN UNITS AS DESIGNATED AND SHOWN ON THE PLAT AND MORE FULLY DESCRIBED IN SECTION 2.3 AND AS PERMITTED BY SECTION 55 - 79.83(B) OF THE ACT.

- THIS PLAT IS BASED UPON A CURRENT FIELD SURVEY, DEEDS AND PLATS OF RECORD. THIS PLAT WAS PREPARED WITH THE BENEFIT OF A CURRENT TITLE REPORT AND IS SUBJECT TO EASEMENTS, SERVITUDES AND COVENANTS OF RECORD.
- 2. PROPERTY REFERENCE: INSTRUMENT #071835 (PLAT), PARCEL G-1, AREA = 755,083 SQ.FT. OR 17.333
- PROPERTY IS ALL OF CITY OF WILLIAMSBURG PARCEL ID: #373-0C-00-G1.
- 4. PROPERTY ADDRESS: #1430 HIGH STREET.
- PROPERTY IS ZONED: ECONOMIC DEVELOPMENT DISTRICT, ED-2.
- PROPERTY IS SERVED BY PUBLIC WATER AND SEWER SERVICES, PROVIDED BY THE CITY OF
- 7. THIS PROPERTY LIES IN FLOOD ZONE X, AREAS DETERMINED TO BE OUTSIDE THE 0.2% ANNUAL CHANCE FLOODPLAIN PER F.I.R.M. #51095C0136D, EFFECTIVE DATE 12/16/2015.
- PORTIONS OF THIS SITE LIE IN RESOURCE MANAGEMENT AREAS (RMA) AS DESIGNATED IN THE CHESAPEAKE BAY PRESERVATION ORDINANCE.
- STRUCTURAL IMPROVEMENTS EXIST ON UNIT 2, UNIT 3, UNIT 4, UNIT 5, UNIT 7, UNIT 8, UNIT 9, UNIT 10,
- 10. CURRENTLY UNIT 1, UNIT 6, AND UNIT 12 ARE VACANT OF STRUCTURAL IMPROVEMENTS.







Hampton Roads | Central Virginia | Middle Peninsula

5248 Olde Towne Road, Suite 1 Williamsburg, Virginia 23188 Phone: (757) 253-0040 Fax: (757) 220-8994 www.aesva.com

roject Contacts: SJB / CMA EXHIBIT D Project Number: W10594-00 CONDOMINIUM PLATS SHOWING Date: SUBMITTED LAND, IMPROVEMENTS AND EXISTING EASEMENTS 1" = 100' 02-26-2021 HIGH STREET CONDOMINIUM Sheet Number

CITY OF WILLIAMSBURG

VIRGINIA