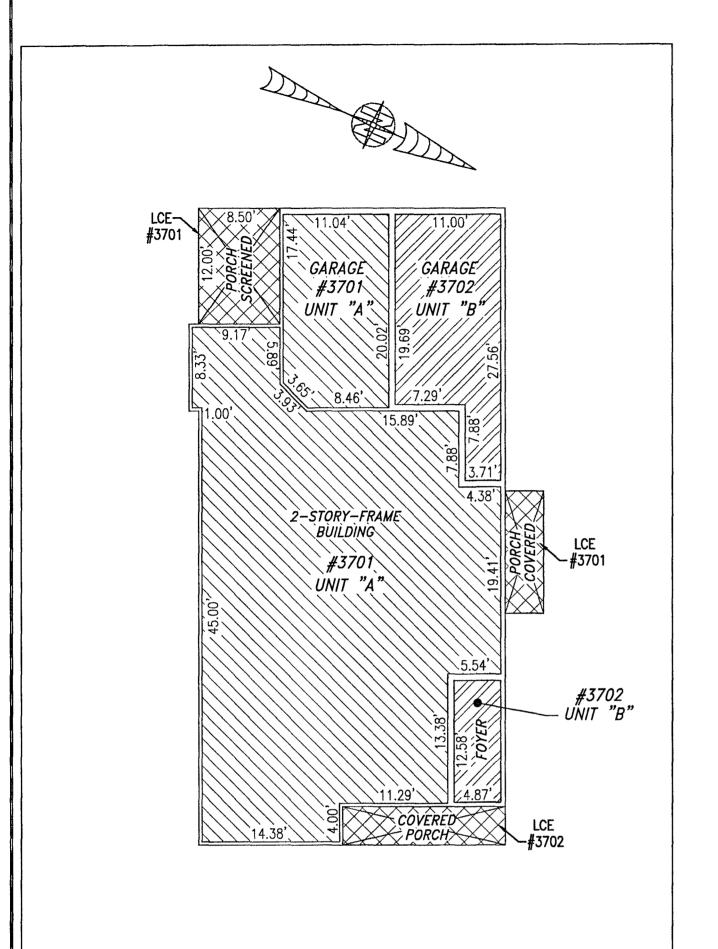
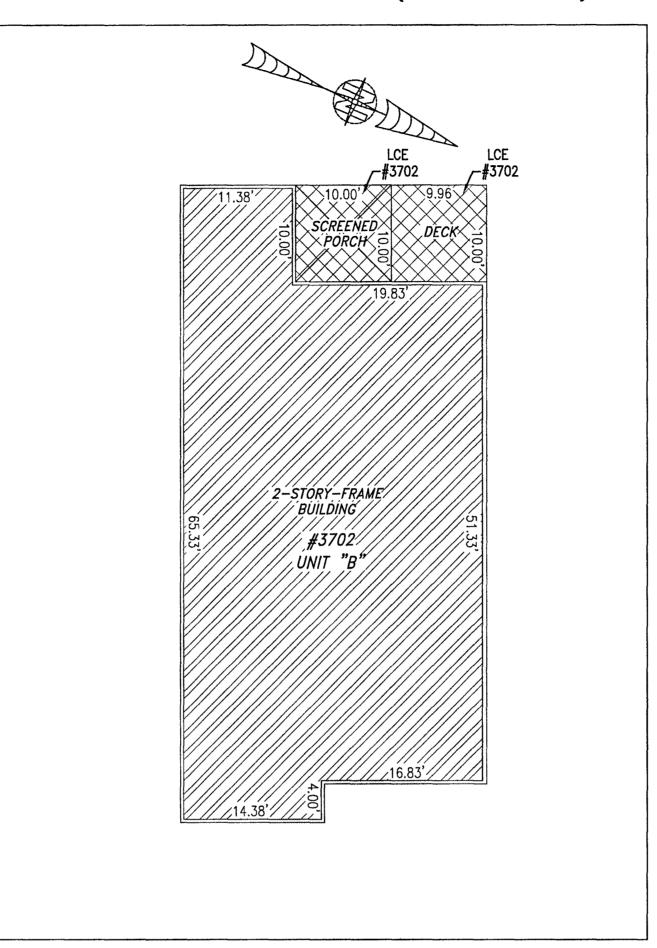
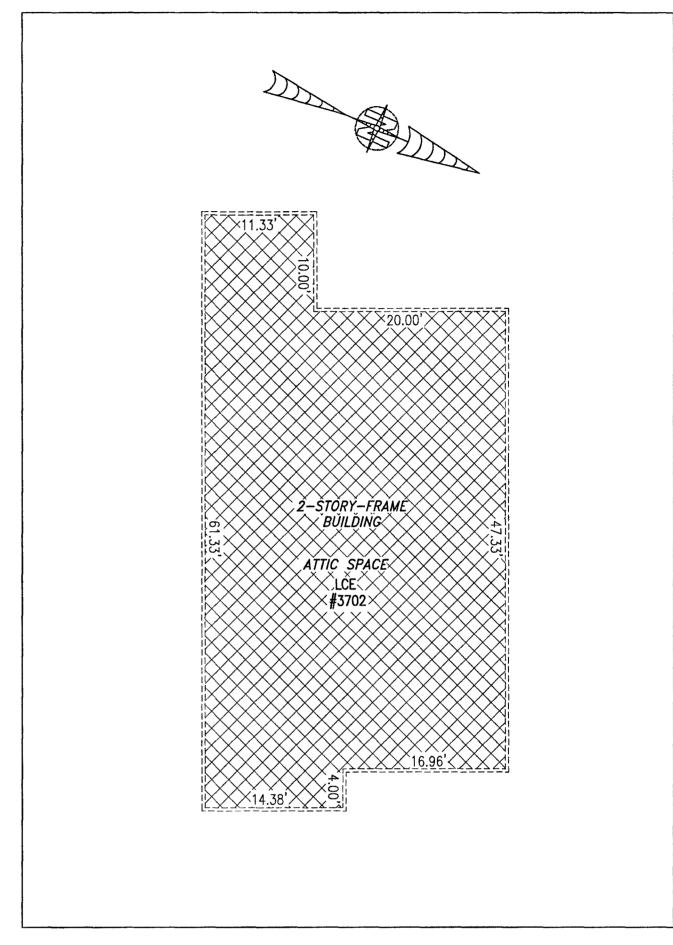
BUILDING 37 (DUPLEX)







FIRST FLOOR

SECOND FLOOR

THIRD FLOOR

5 Large/2 Plat(s) Recorded herewith as # 210007709

UNIT ID	UNIT DESCRIPTION	UNIT ADDRESS
A	-INDICATES AREA OF UNIT 3701	#3701 QUEENS PATH
В ///	-INDICATES AREA OF UNIT 3702	#3702 QUEENS PATH
	-INDICATES COMMON ELEMENT	
	INDICATES LIMITED COMMON ELEMENT	

City of Williamsburg & County of James City
Circuit Court: This PLAT was recorded on

April 19,2021

at 9:34 AMPM, PB PG

Document # 210007109

MONA A. FOLEY, CLERK

O 10 20 30 FEET

GRAPHIC SCALE: 1" = 10'

I HEREBY CERTIFY THAT THIS PLAT IS ACCURATE AND THAT IT COMPLIES WITH THE PROVISIONS OF THE CODE OF VIRGINIA OF 1950 AS AMENDED, § 55.1-1920A & B AND I FURTHER CERTIFY THAT ALL IMPROVEMENTS THEREOF DEPICTED HEREON, PURSUANT TO THE CODE OF VIRGINIA § 55.1-1920B, ARE SUBSTANTIALLY COMPLETE.



THIS SHEET: FLOOR PLANS

PHASE 37
CONDOMINIUM PLAT AND PLAN
OF
THE PROMENADE
AT

JOHN TYLER

A CONDOMINIUM , JAMES CITY COUNTY, VIRGINIA

Jo# 160921 JAMES CITY COUNTY,

Hayden Frye and Associates, Inc.

Land Surveyors

333 KELLAM ROAD, SUITE 200

VIRGINIA BEACH, VA., 23462

PH: (757) 491-7228 FX:(757) 491-7229

S

DATE: APRIL 8, 2021 SCALE: 1"=10'

SCALE: 1"=10"
SHEET 5 OF 5 THIS PHASE