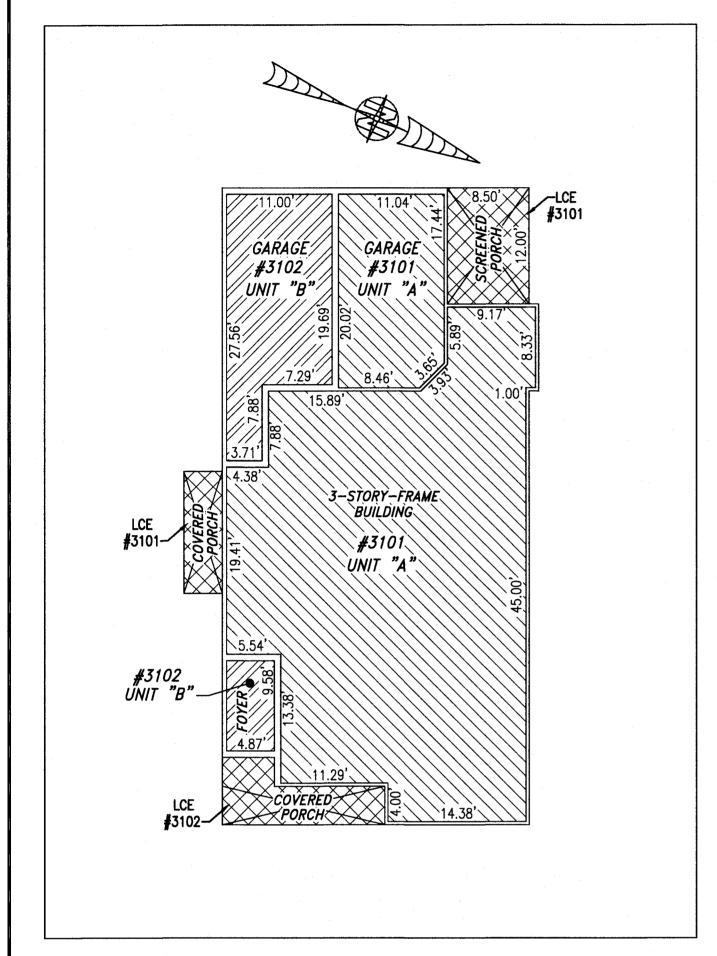
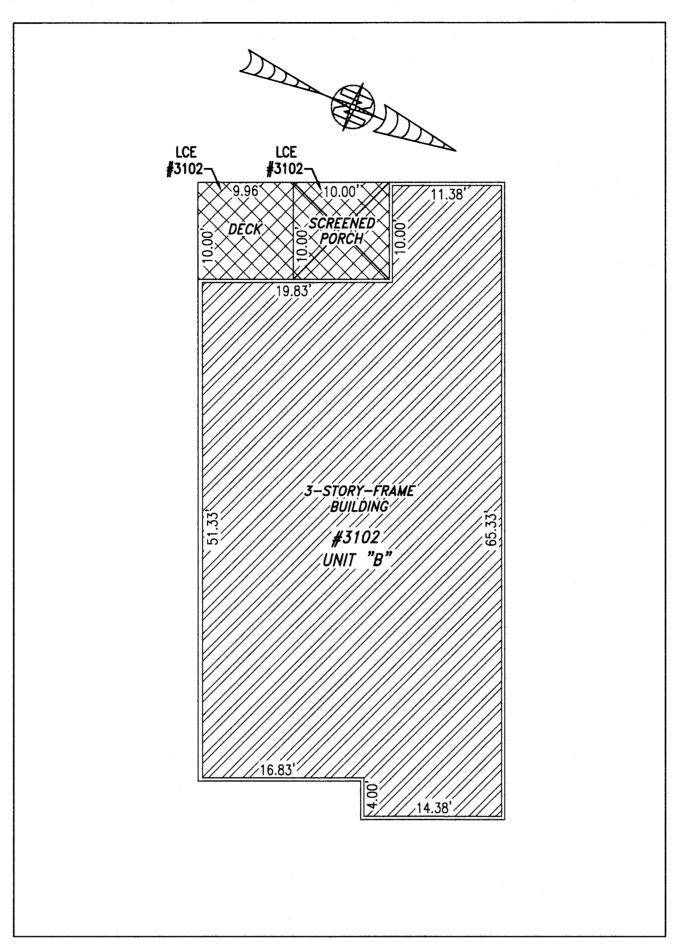
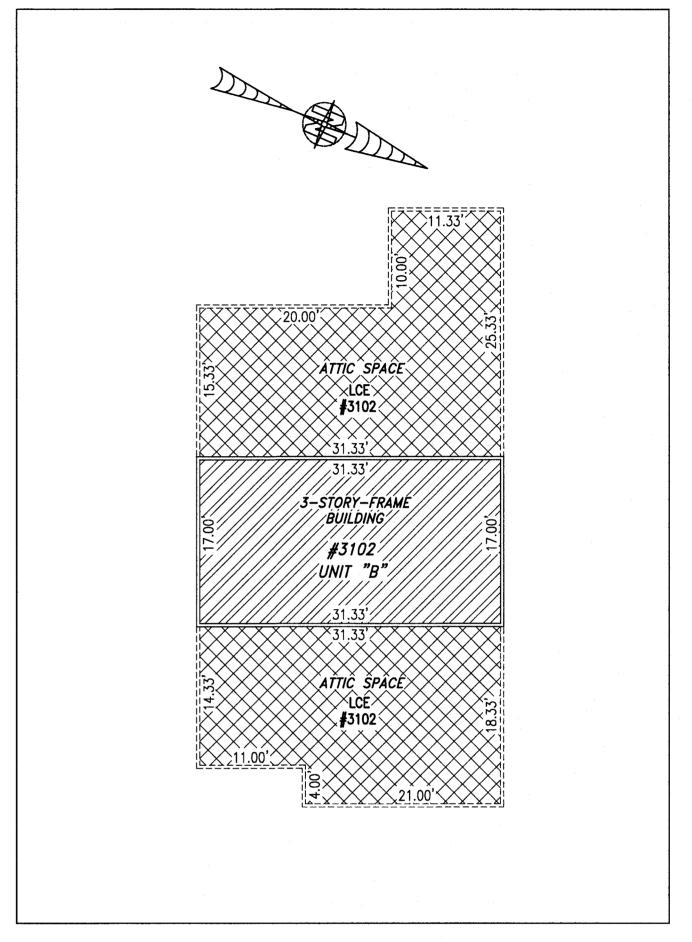
BUILDING 31 (DUPLEX)








FIRST FLOOR

UNIT ID	UNIT DESCRIPTION	UNIT ADDRESS
A	-INDICATES AREA OF UNIT 3101	#3101 QUEENS PATH
B ////	-INDICATES AREA OF UNIT 3102	#3102 QUEENS PATH
	-INDICATES COMMON ELEMENT	
	-INDICATES LIMITED COMMON ELEMENT	

SECOND FLOOR

I HEREBY CERTIFY THAT THIS PLAT IS ACCURATE AND THAT IT COMPLIES WITH THE PROVISIONS OF THE CODE OF VIRGINIA OF 1950 AS AMENDED, § 55.1-1920A & B AND I FURTHER CERTIFY THAT ALL IMPROVEMENTS THEREOF DEPICTED HEREON, PURSUANT TO THE CODE OF VIRGINIA § 55.1-1920B, ARE SUBSTANTIALLY COMPLETE.



O 10 20 30 FEET

GRAPHIC SCALE: 1" = 10'

THIRD FLOOR

THIS SHEET: FLOOR PLANS

PHASE 31
CONDOMINIUM PLAT AND PLAN
OF
THE PROMENADE

JOHN TYLER

A CONDOMINIUM

Jo# 160921 JAMES CITY COUNTY, VIRGINIA



Hayden Frye and Associates, Inc. Land Surveyors

333 KELLAM ROAD, SUITE 200
VIRGINIA BEACH, VA., 23462
PH: (757) 491-7228 FX:(757) 491-7229

DATE: JULY 13, 2020 SCALE: 1"=10' SHEET 5 OF 5 THIS PHASE