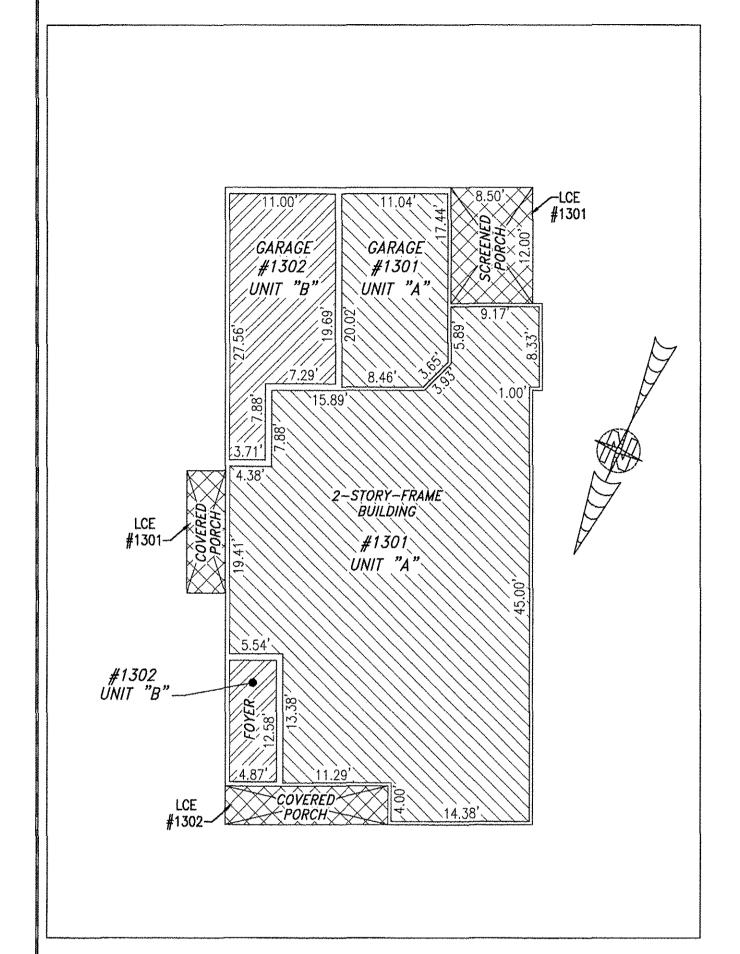
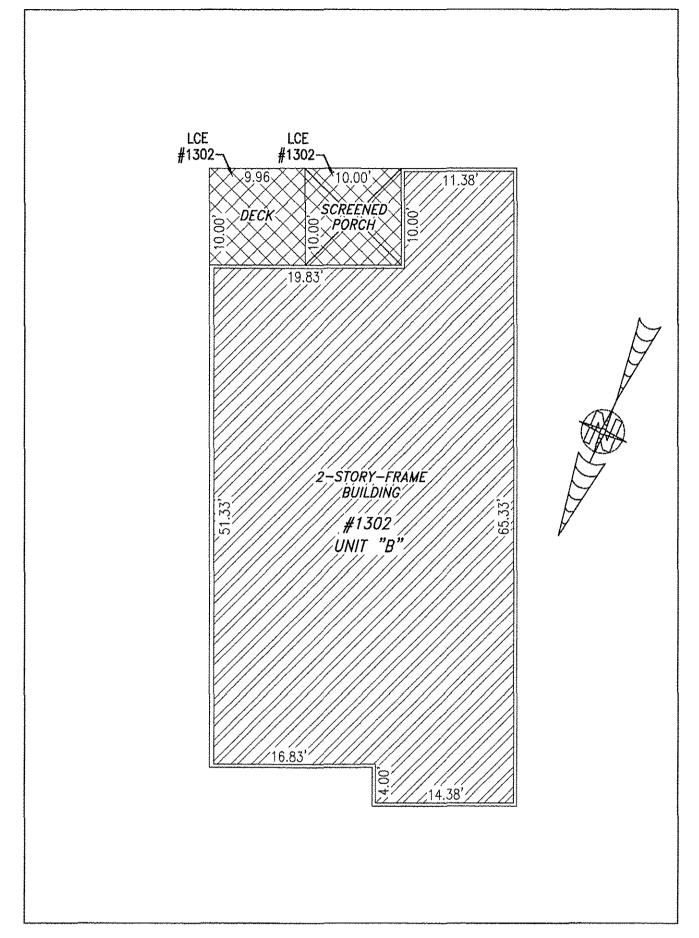
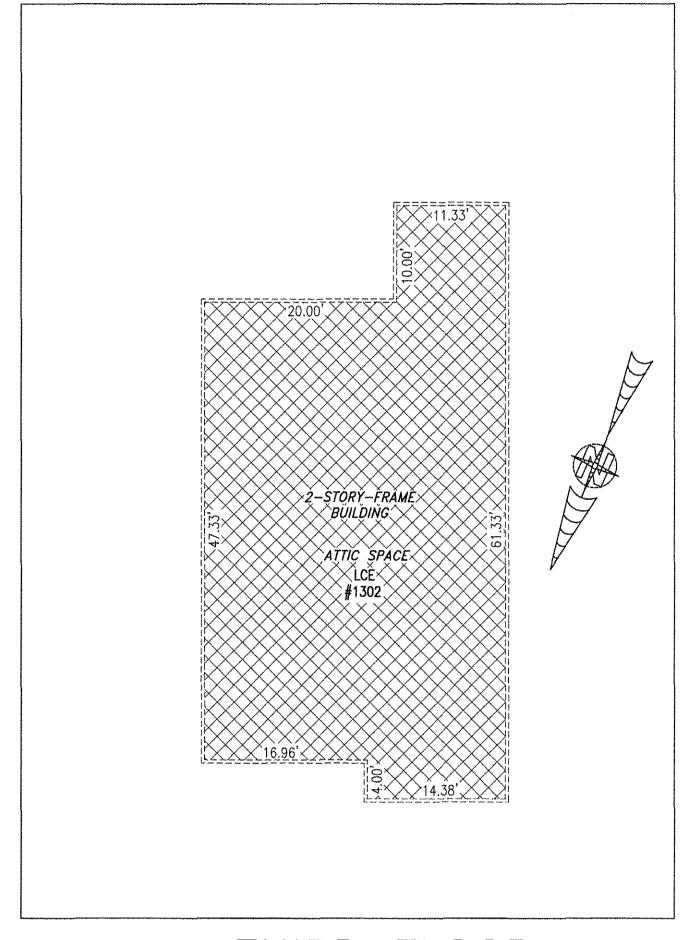
BUILDING 13 (DUPLEX)







FIRST FLOOR

SECOND FLOOR

GRAPHIC SCALE: 1" = 10'

THIRD FLOOR

UNIT DESCRIPTION UNIT ID UNIT ADDRESS -INDICATES AREA OF UNIT 1301 #1301 FARRINGDON WAY #1302 FARRINGDON WAY -INDICATES AREA OF UNIT 1302 -INDICATES COMMON ELEMENT

-INDICATES LIMITED COMMON ELEMENT

5 Large/Small*Plat(s) Recorded City of Williamsburg & County of James City Circuit Court: This PLAT was recorded on Jun + 13, 2018 at //:52 AM/PM. PB PG Document # 180010007 MONA A. FOLEY, CLERK Mana A. Adery

30 FEET

I HEREBY CERTIFY THAT THIS PLAN IS ACCURATE AND THAT IT COMPLIES WITH THE PROVISIONS OF THE CODE OF VIRGINIA OF 1950 AS AMENDED, § 55-79.58

AND I FURTHER CERTIFY THAT ALL UNITS THEREOF DEPICTED HEREON, PURSUANT

TO THE CODE OF VIRGINIA § 55-79.58B, ARE SUBSTANTIALLY COMPLETE.

JCC Subdivision Agent F64 Approval Not Required

THIS SHEET: FLOOR PLANS

PHASE 13 CONDOMINIUM PLAT AND PLAN

THE PROMENADE

JOHN TYLER

A CONDOMINIUM

JAMES CITY COUNTY, VIRGINIA



Jo# 160921

Hayden Frye and Associates, Inc. Land Surveyors

DATE: MAY 24, 2018 SCALE: 1"=10' SHEET 5 OF 5 THIS PHASE