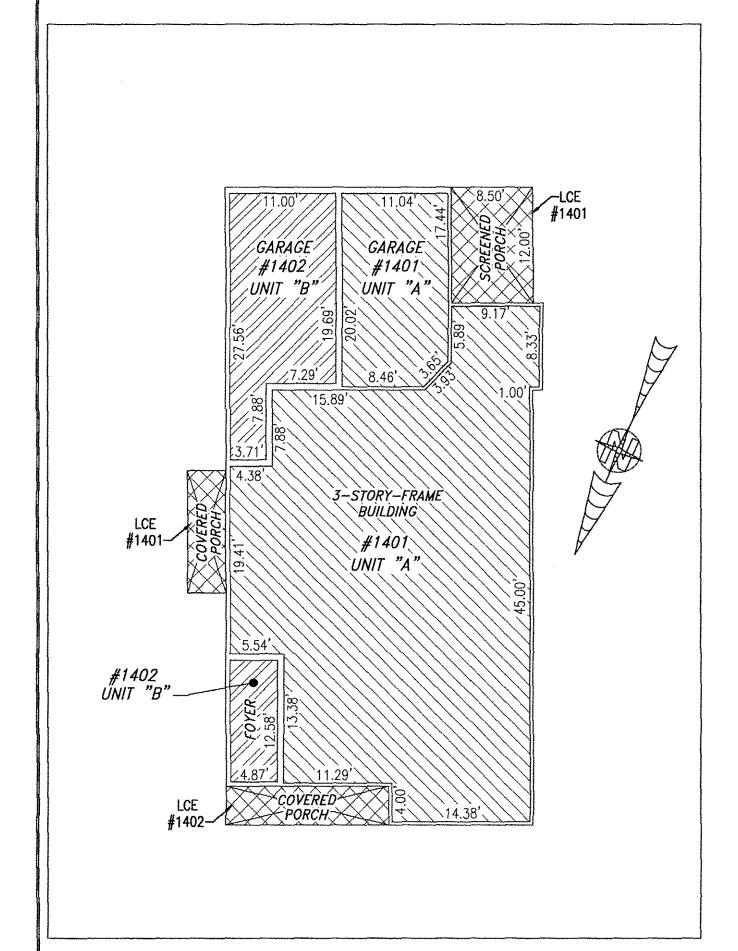
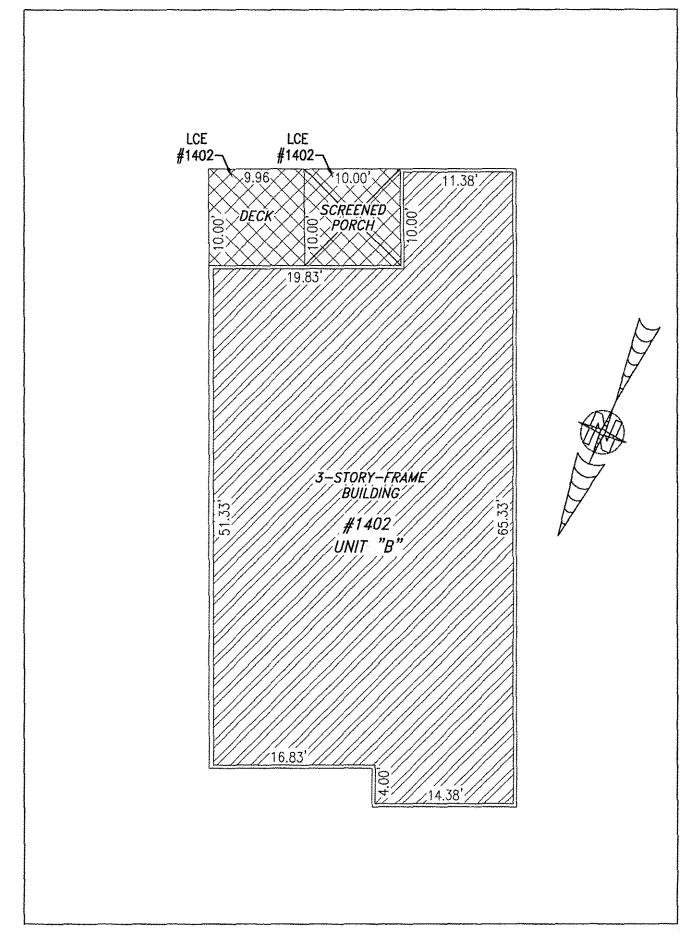
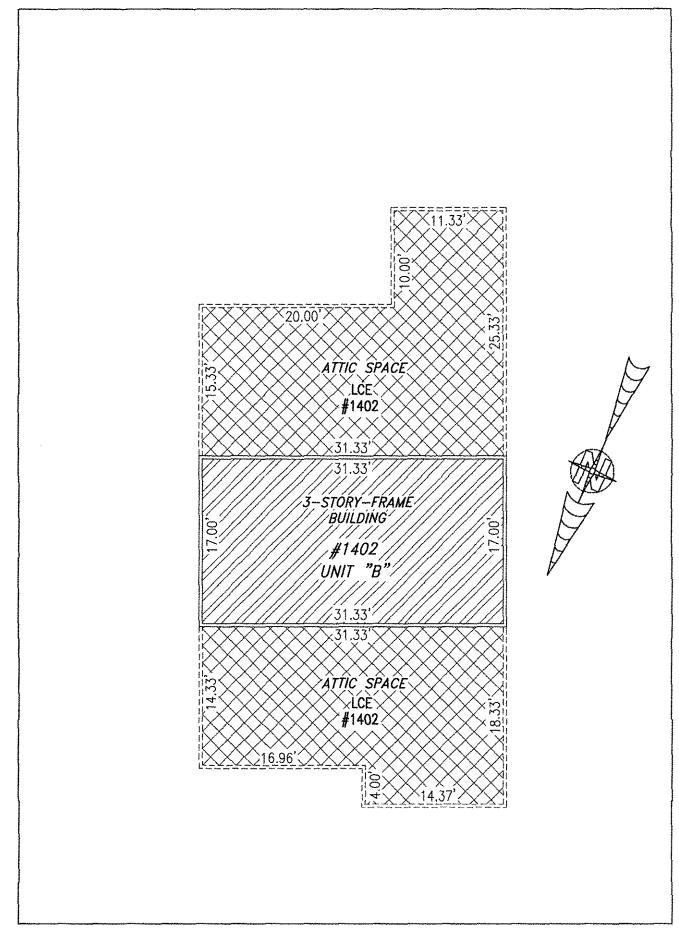
BUILDING 14 (DUPLEX)







FIRST FLOOR

SECOND FLOOR

GRAPHIC SCALE: 1" = 10'

THIRD FLOOR

| UNIT ID | UNIT DESCRIPTION | UNIT ADDRESS |
|---------|-----------------------------------|----------------------|
| A | -INDICATES AREA OF UNIT 1401 | #1401 FARRINGDON WAY |
| В //// | -INDICATES AREA OF UNIT 1402 | #1402 FARRINGDON WAY |
| | -INDICATES COMMON ELEMENT | |
| | -INDICATES LIMITED COMMON ELEMENT | |

Large/Sma# Plat(s) Recorded herewith as # 180009579

City of Williamsburg & County of James City Circuit Court: This PLAT was recorded on (0-(0-2018) at 2:34 AMPM) PB PG

Document # 180009579

MONA A. FOLEY, CLERK

MONA A. Hely Clerk

30 FEET

I HEREBY CERTIFY THAT THIS PLAN IS ACCURATE AND THAT IT COMPLIES WITH THE PROVISIONS OF THE CODE OF VIRGINIA OF 1950 AS AMENDED, § 55-79.58

AND I FURTHER CERTIFY THAT ALL UNITS THEREOF DEPICTED HEREON, PURSUANT

TO THE CODE OF VIRGINIA § 55-79.58B, ARE SUBSTANTIALLY COMPLETE.

JCC Subdivision Agent E6C Approval Not Required THIS SHEET: FLOOR PLANS

Jo# 160921

PHASE 14
CONDOMINIUM PLAT AND PLAN
OF
THE PROMENADE

THE PROMENADE AT

JOHN TYLER

A CONDOMINIUM

JAMES CITY COUNTY, VIRGINIA



DATE: MAY 21, 2018
SCALE: 1"=10'

SHEET 5 OF 5 THIS PHASE