


ENGINEERS OR SURVEYORS CERTIFICATE

I HEREBY CERTIFY THAT TO THE BEST OF MY KNOWLEDGE OR BELIEF, THIS PLAT COMPLIES WITH ALL OF THE REQUIREMENTS OF THE BOARD OF SUPERVISORS AND ORDINANCES OF THE COUNTY OF JAMES CITY, VIRGINIA, REGARDING THE PLATTING OF SUBDIVISIONS WITHIN THE COUNTY.

08/31/2017 DATE

PETER FARRELL, L.S., LIC. NO 2036



CERTIFICATE OF APPROVAL

THIS SUBDIVISION IS APPROVED BY THE UNDERSIGNED IN ACCORDANCE WITH WITH EXISTING SUBDIVISION REGULATIONS AND MAY BE ADMITTED TO RECORD.

9/26/17 DATE

The Cook.
SUBDIVISION AGENT OF JAMES CITY COUNTY

25 Sept 201

VIRGINIA DEPARTMENT OF TRANSPORTATION

PROPERTY INFORMATION

PARCEL ID #4820100004
3 MARCLAY ROAD
WILLIAMSBURG, VA 23185
ZONING DISTRICT: R8 (RURAL RESIDENTIAL)

PARCEL ID #4820100005A 100 MARCLAY ROAD WILLIAMSBURG, VA 23185 ZONING DISTRICT: R8 (RURAL RESIDENTIAL)

BUILDING SETBACKS (BSL)

FRONT = 35'
REAR = 35'
SIDE = 15'

CERTIFICATE OF SOURCE OF TITLE (PARCEL ID 4820100004)

THE PROPERTY SHOWN ON THIS PLAT WAS CONVEYED BY LARRY T. WALTRIP & DUDLEY S. WALTRIP, TRUSTEES OF THE DUDLEY C. WALTRIP FAMILY TRUST, TO LARRY T. WALTRIP & DUDLEY S. WALTRIP BY THAT CERTAIN DEED DATED DECEMBER 30, 2013 AND RECORDED IN THE OFFICE OF THE CLERK OF THE CIRCUIT COURT OF THE COUNTY OF JAMES CITY ON FEBRUARY 4, 2014 AS INSTRUMENT #140001955.

OWNER'S CERTIFICATE

THE BOUNDARY LINE ADJUSTMENT OF THE PROPERTY AS SHOWN ON THIS PLAT IS WITH THE FREE CONSENT AND IN ACCORDANCE WITH THE DESIRES OF THE UNDERSIGNED OWNERS, PROPRIETORS AND OR TRUSTERS

LARRY X. WALTRIP 9/25/2017

CERTIFICATE OF NOTARIZATION

STATE OF VIRGINIA

CITY/COUNTY OF WILLIAMS DUTY

I, Mary G. Jackson, A NOTARY PUBLIC IN

AND FOR THE CITY/COUNTY AND STATE AFORESAID, DO

HEREBY CERTIFY THAT THE PERSONS WHOSE NAMES ARE

SIGNED TO THE FOREGOING WRITING HAS ACKNOWLEDGED THE SAME BEFORE ME IN THE CITY/COUNTY AFORESAID. GIVEN UNDER MY HAND THIS 25th DAY OF September, 2017.

MY COMMISSION EXPIRES 8-31-20

Many H. Jackson NOTARY PUBLIC

MARCLAY ROAD

-PROPERTY OF

LARRY T. WALTRIP & DUDLEY S. WALTRIP

PARCEL ID: 4820100004 INST. #140001955 (DEED)

INST. #120024607 (PLAT)

OVERALL MAP

600

SEE SHEET 2 FOR DETAIL

SCALE: 1"=600'

1200

1800

REGISTRATION NO. _____

150753

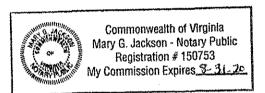
WILLIAMSBURG PROPERTY
PARCEL JAMESTO OF
INST. 130: 482010 AIRPORT,
#12002460> (DEED)
(PLAT)

APPROXIMATE FIRM-

APPROXIMATE LIMITS OF RPA-

PER JCC GIS MAPPING

ZONE BOUNDARY



OWNER'S CERTIFICATE

THE BOUNDARY LINE ADJUSTMENT OF THE PROPERTY AS SHOWN ON THIS PLAT IS WITH THE FREE CONSENT AND IN ACCORDANCE WITH THE DESIRES OF THE UNDERSIGNED OWNERS, PROPRIETORS AND OR TRUSTEES.

DUDLEY S. WALTRIP DATE

CERTIFICATE OF NOTARIZATION

STATE OF VIRGINIA

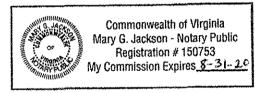
I, Mary G. Jackson, A NOTARY PUBLIC IN AND FOR THE CITY/COUNTY AND STATE AFORESAID, DO

HEREBY CERTIFY THAT THE PERSONS WHOSE NAMES ARE SIGNED TO THE FOREGOING WRITING HAS ACKNOWLEDGED THE SAME BEFORE ME IN THE CITY/COUNTY AFORESAID. GIVEN UNDER MY HAND THIS 25th DAY OF September, 2017.

MY COMMISSION EXPIRES 5-31-20

Mary H. Jackson
NOTARY PUBLIC

REGISTRATION NO. ___ 150753



RECOR

ZONE "X"

ZONE "AE

CERTIFICATE OF SOURCE OF TITLE (PARCEL ID 4820100005A)

THE PROPERTY SHOWN ON THIS PLAT WAS CONVEYED BY MARY S. & DUDLEY C. WALTRIP TO WILLIAMSBURG-JAMESTOWN AIRPORT, INC. BY THAT CERTAIN DEED DATED SEPTEMBER 1, 1970 AND RECORDED IN THE OFFICE OF THE CLERK OF THE CIRCUIT COURT OF THE COUNTY OF JAMES CITY ON FEBRUARY 22, 1971 IN DEED BOOK 130 AT PAGE 144.

OWNER'S CERTIFICATE

THE BOUNDARY LINE ADJUSTMENT OF THE PROPERTY AS SHOWN ON THIS PLAT IS WITH THE FREE CONSENT AND IN ACCORDANCE WITH THE DESIRES OF THE UNDERSIGNED OWNERS, PROPRIETORS AND OR TRUSTEES.

ARRY 7. WALTRIP, PRESIDENT/CEO /DATE

CERTIFICATE OF NOTARIZATION

STATE OF VIRGINIA

CITY/COUNTY OF Williamsburg


I, Mary G. Jackson, A NOTARY PUBLIC IN
AND FOR THE CITY/COUNTY AND STATE AFORESAID, DO
HEREBY CERTIFY THAT THE PERSONS WHOSE NAMES ARE
SIGNED TO THE FOREGOING WRITING HAS ACKNOWLEDGED THE

SAME BEFORE ME IN THE CITY/COUNTY AFORESAID. GIVEN UNDER MY HAND THIS 25th DAY OF September, 2017.

MY COMMISSION EXPIRES 8-31-2022

Mary H. Jackson NOTARY PUBLIC

REGISTRATION NO. _____ 150753



BOUNDARY LINE ADJUSTMENT

BETWEEN THE PROPERTIES OF

LARRY T. WALTRIP & DUDLEY S. WALTRIP

AND

WILLIAMSBURG-JAMESTOWN AIRPORT, INC.

MESIOWN DISTRICT

JAMESTOWN DISTRICT, JAMES CITY COUNTY, VIRGINIA

DATE: 08/31/2017 LRI JOB #17-182



ENGINEERING & SURVEYING CONSULTANTS

3925 Midlands Road Williamsburg, VA 23188 Ph: (757) 565—1677 Fax: (757) 565—0782 web: landtechresources.com

JCC S-0020-2017

STATE OF VIRGINIA, JAMES CITY COUNTY

TESTE MONA A. FOLEY, CLERK

My Horey DC

herewith as # 1700 (9358

COLLEGE CREEK