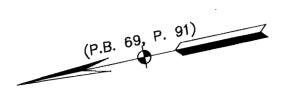
#032293

EXHIBIT B-19 SUPPLEMENTAL CONDOMINIUM PLAT

WYNDHAM PLANTATION CONDOMINIUM


WILLIAMSBURG, VIRGINIA SCALE: 1"=20' SEPTEMBER 3, 2003

JOHN E. SIRINE AND ASSOCIATES, LTD. SURVEYORS • ENGINEERS • PLANNERS VIRGINIA BEACH, VIRGINIA (757) 486-4910



NOW OR FORMERLY COMMON AREA, BARCLAY SQUARE (P.B. 29, P. 62)

THE UNDERSIGNED CERTIFIES THAT THESE PLATS ARE ACCURATE AND COMPLY WITH THE PROVISIONS OF CODE OF VIRGINIA, SECTION 55-79.58.A AND THAT ALL UNITS OR PORTIONS THEREOF DEPICTED HEREON AND ALL COMMON ELEMENTS HAVE BEEN SUBSTANTIALLY COMPLETED, UNLESS OTHERWISE NOTED.



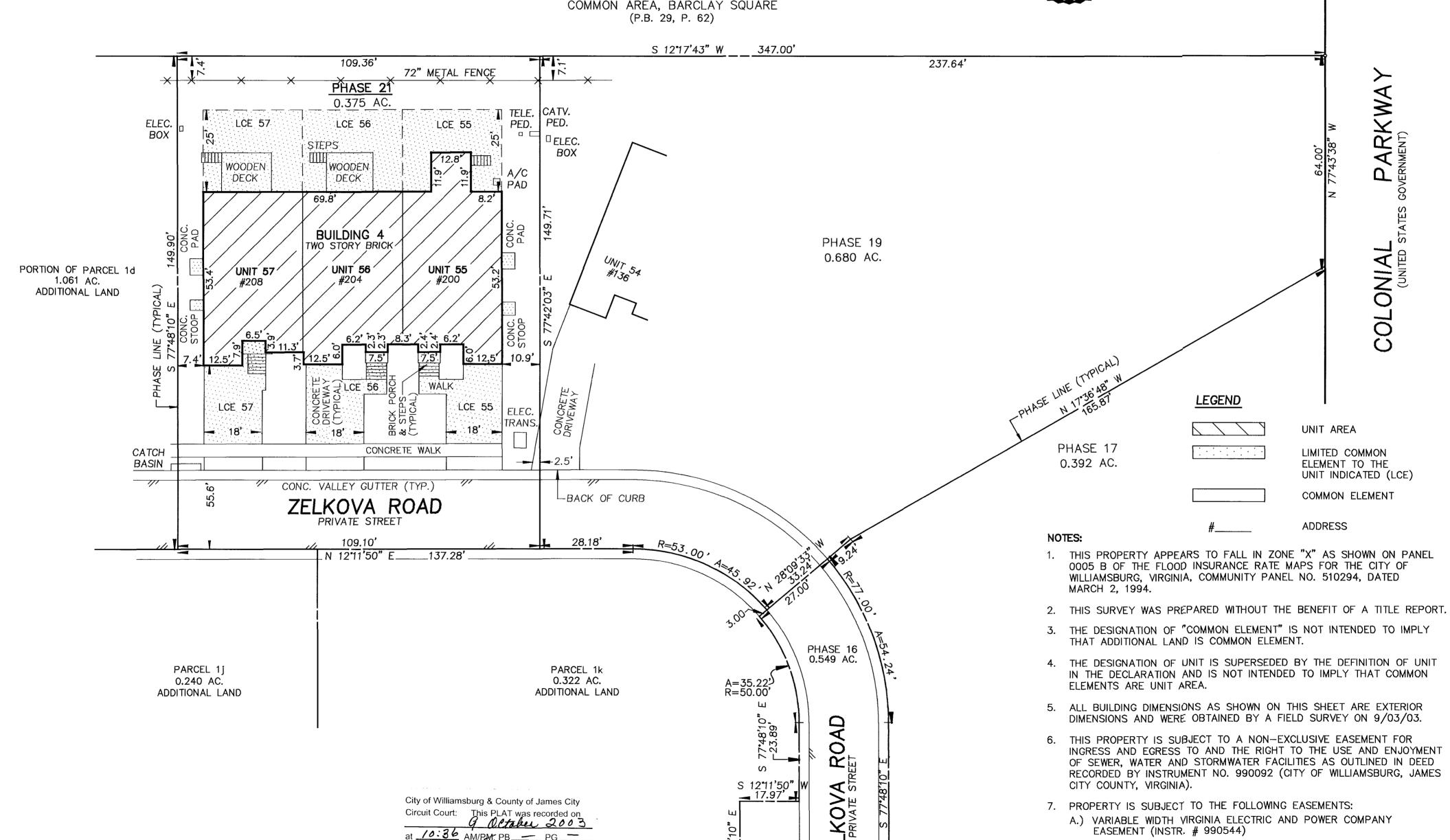
JEFFREY D. WILLIAMS

A.) VARIABLE WIDTH VIRGINIA ELECTRIC AND POWER COMPANY

B.) 10' BELL ATLANTIC EASEMENT (INSTR. # 9801390)

EASEMENT (INSTR. # 990544)

JEFFREY D. WILLIAMS, L.S.



Circuit Court: This PLAT was recorded on

at _/0:36 AM/PM PB ___ PG __

Retry Woobilge Clerk

DOCUMENT # 032293

BETSY B. WOOLRIDGE, CLERK

80 FEET

G October 2003

GRAPHIC SCALE

SHEET 2 OF 4